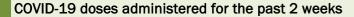
COVID-19: vaccine summary

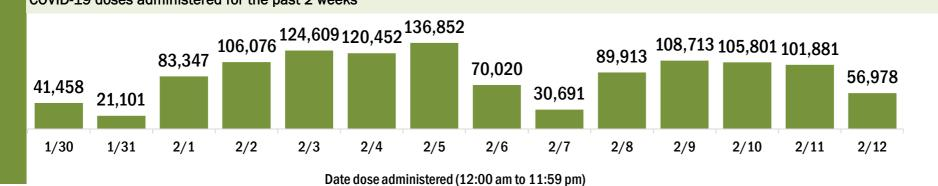
Vaccination data through Feb 12, 2021 as of Feb 13, 2021 at 12:05 AM

Data in this report are provisional and subject to change.

Data in this summary pertain to COVID-19 vaccines approved by the U.S. Food and Drug Administration and have been issued an Emergency Use Authorization. These data summarize the number of people who have received either their first dose or have completed the series for a COVID-19 vaccine. A person can only be counted in one category, first dose or series complete. After individuals receive their second dose, they are moved from the first dose column to the series completed column.

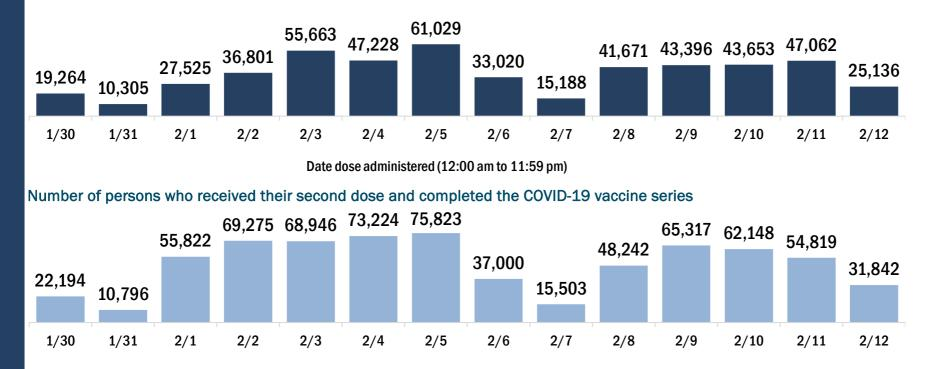
COVID-19 doses administered in Florida		Demographic summary	First dose	Series complete	
Doses administered	3,322,198	Age group	1,265,568	1,028,315	
Total number of doses of the COVID-19 vaccine that have been	administered in	16-24 years	12,205	16,563	
Florida.		25-34 years	31,655	63,757	
Develops vessionstand for COV/ID 10 in Florida		35-44 years	40,282	78,172	
Persons vaccinated for COVID-19 in Florida		45-54 years	53,293	91,191	
Total people vaccinated	2,293,883	55-64 years	92,103	109,892	
First dose	1,265,568	65-74 years	576,157	366,318	
Series completed	1,028,315	75-84 years	339,287	211,991	
First dose: received their first dose of the COVID-19 vaccine.		85+ years	120,586	90,431	
Series complete: received all recommended doses of the C	COVID-19 vaccine to	Race	1,265,568	1,028,315	
be considered fully immunized.		American Indian/Alaskan	4,496	3,493	
		Black	70,315	53,012	
		Other	124,086	167,687	
		Unknown	272,061	110,492	
		White	794,610	693,631	
		Other race includes Asian, native	Hawaiian/Pacific Isl	ander, or other.	
		Ethnicity	1,265,568	1,028,315	
		Hispanic	98,902	102,068	
		Non-Hispanic	553,057	556,588	
		Unknown	613,609	369,659	
		Gender	1,265,568	1,028,315	
		Female	719,788	604,414	
		Male	537,986	422,254	
		Unknown	7,794	1,647	







Number of persons who received their first dose of the COVID-19 vaccine



Date dose administered (12:00 am to 11:59 pm)

COVID-19: vaccine summary

Vaccination data through Feb 12, 2021 as of Feb 13, 2021 at 12:05 AM

Data in this report are provisional and subject to change.

Data in this summary pertain to COVID-19 vaccines approved by the U.S. Food and Drug Administration and have been issued an Emergency Use Authorization. These data summarize the number of people who have received either their first dose or have completed the series for a COVID-19 vaccine. A person can only be counted in one category, first dose or series complete. After individuals receive their second dose, they are moved from the first dose column to the series completed column.

County of residence First doe Series Total people First does Complete Print does Alashua 106 664 772 15,412 22,218 complete Bayer 903 242 1,145 12,449 6,129 0,1013 Bayer 903 242 1,145 12,449 6,128 0,243 Broward 1,1506 1,893 1,060 4,3024 21,154 1,174 1,018 Broward 1,1506 1,289 3,495 9,623 9,966 1 Chymer 203 70 27,3 1,1174 7,995 1 Coller 3,394 1784 10,0624 2,251 1 1,556 1 1,556 12,277 2,360 1 1,555 12,2 67 1,541 1,455 1 1,556 1,247,79 2 0 0 0 1,41 1,41 1,455 1,41 1,456 1,41 1,456 1,41 1,456 <th></th> <th colspan="3">Yesterday (Feb 12)</th> <th colspan="4">Cumulative</th>		Yesterday (Feb 12)			Cumulative			
Abchun 108 664 772 19.412 12.128 Bay 903 242 1.145 12.429 6.1390 Bay 903 242 1.145 12.429 6.1393 Breward 5.11 5.19 1.060 4.3024 2.1554 Breward 5.11 5.19 1.060 4.3024 2.554 Carinoun 4.22 855 9.77 7.11 7.039 Carinoun 4.22 856 9.77 1.1374 7.939 Columon 3.23 1.43 9.1 2.275 1.42.477 2.551 Columon 3.84 5.3 9.1 2.275 3.24.475 8.56.463 David 5.50 2.205 2.755 4.2.4.75 8.56.43 David 5.50 2.20 3.354 4.30 9.0 David 5.50 2.24.755 5.42.4.75 5.54.63 5.27 David 5.50 2.21.55 3.34.99 <t< th=""><th>County of residence</th><th></th><th>Series</th><th></th><th>First dose</th><th>Series</th><th>Total people vaccinated</th></t<>	County of residence		Series		First dose	Series	Total people vaccinated	
Beker 26 60 86 1,190 1,131 Bredrord 14 202 2,145 1,273 1,135 Bredrord 14 202 2,16 1,274 1,135 Broward 1,506 1,899 3,495 95,623 99,865 1 Broward 1,606 1,899 3,617 1,1174 1,795 1 Chran 2,30 70 273 4,33,01 1,5596 1 Columbu 380 33 91 2,2757 2,2560 1 Dode 0 1.8 1.8 8.383 358 1 1,423 1,423 Dode 0 1.8 1.8 3.345 1,423 1,423 1,423 Dode 0 1.8 1.438 3.343 1,423 1,423 Dode 0 1.44 1.445 2.857 1,433 1,423 Dode 0 1.44 1.14 1.4470 1	Alachua	108			19,412		41,540	
Bristroria 14 22 216 1.274 1.08 Brownd 1.506 1.99 3.495 95.625 99.396 1.094	Baker	26	60	86	1,190	1,013	2,203	
Broward 541 513 1.060 43.024 2154 254 Carbon 42 55 97 7.21 1.044 Carbon 42 55 97 7.21 1.044 Carbon 124 54 17.8 1.1,174 7.993 Civier 124 54 17.8 1.1,174 7.995 Colier 203 70 2.73 4.3301 1.5.29 Colier 203 70 2.73 4.3201 1.2.979 2.980 Dade 5.223 3.334 6,647 1.0.1812 1.2.791 2. Dava 550 2.205 2.2.755 42.2.475 5.643 3.991 Dava 550 2.205 2.2.755 1.0.990 8.03 3.991 Dava 550 2.205 2.2.755 1.0.990 8.03 3.991 Encombia 58 57 95 1.0.990 8.03 3.991 Encombia	Вау	903	242		12,459	6,126	18,585	
Broward 1.506 1.99 3.495 95.625 97 1.004 Carlota 379 1.83 562 15.239 1.033 Clavics 124 64 178 11.174 7.995 Clavics 124 64 178 10.624 9.231 Columbia 380 63 91 2.975 12.976 2.976 Columbia 385 12 67 1.843 1.455 2.050 Doid 550 120 67 1.843 1.455 2.051 Doid 550 2.03 2.755 42.475 1.554 3.05 Doid 60 1.8 1.8 3.34 3.05 2.053 3.05<	Bradford						2,292	
Calibour 42 55 97 721 1.004 Charlotte 379 183 562 15.200 7.595 Charlotte 203 70 273 43.901 15.829 Coller 203 70 273 43.901 15.829 Dade 5.293 3.844 8.647 101.812 124.779 2 Dade 5.63 1.1 6.6 1.441 1.489 2 Date 0 2.205 2.785 4.205 3.583 3 Date 0 2.205 2.785 4.205 3.583 3 Pager 1104 4.22 1.464 1.899 9 3 4 3 4.39 2.557 3	Brevard					,	64,578	
Charlotte 379 183 562 15.290 7.893 Cluy 380 394 7784 10.624 7.993 Clay 380 53 91 2.978 2.980 Columbia 38 53 91 2.978 2.980 Datie 5.59 1.2 67 1.541 1.445 2 Destr 0 18 383 363 364 2.978 2.980 Diet 0 18 18 383 336 336 336 336 Davit 5.50 2.005 2.755 4.24.75 55.433 1350 Escambia 2.39 188 428 2.135 350 36 Reger 1.04 42 1.46 1.1375 4.221 1 Tarnkin 38 51 98 1.34 3410 34 Galdia 1.1 1.2 44 440 450 453 411							195,594	
Cirus 124 54 178 11174 7.995 Coller 390 394 764 10.524 9.21 Coller 203 70 273 43.901 15.529 Dade 5.293 3.354 8.647 101.812 124.779 2 Desto 0 18 18 838 336 361 144.775 42.21.95 13.509 Flager 10.04 42 146 11.975 42.21 1 Frankin 38 57 95 1.099 803 Gadeson 6.653 1.11 12 470 4.401 Gadeson 1.011 1.019 828 1.014 1.019 828 1.011 1.013 826 1.014 1.013 826 1.014 1.014 1.014 1.014 1.014 1.014 1.014 1.014 1.014 1.014 1.014 1.014 1.014 1.014 1.014 1.014 1.014 1.014 1.014 1.0							1,725	
Cley 390 394 764 10.624 9.251 Columbia 38 53 91 2.978 2.960 Dade 5.293 3.354 8,647 10.1812 124.779 2 Desto 0 18 18 838 336 Divid 0 18 18 838 336 David 55 1.2 6.7 1.541 1.445 David 55 1.20 6.7.755 42.475 55.463 Escambia 239 159 42.09 403 3 Gadsden 87 351 438 3.419 2.557 Glados 1 1.1 1.2 470 430 Guif 50 85 135 1.29 901 Hamiton 76 334 410 519 826 Hardin 10 1.34 1.301 2.857 1 Harinto 10 1.34							22,883	
Contering 203 70 273 43.901 15.729 Dade 5.293 3.364 8.647 101.812 12.47.79 2 Desto 0 18 18 8.38 3.86 101.812 12.47.79 2 Divid 0 18 18 8.38 3.86 3.86 Divid 0 14 14.8 13.89 3.86 3.86 Eager 10.04 4.2 14.66 11.975 4.2.21 1.755 Franklin 38 57 95 1.099 8.03 6.33 Gadeden 37 1.361 1.142 4.70 4.40 1.36 1.13 1.269 9.01 1.361 1.142 1.400 4.30 1.33 1.268 1.44 1.482 1.434 1.432 1.442 1.44 1.483 1.123 1.344 1.422 1.44 1.442 1.44 1.442 1.44 1.442 1.44 1.442 1.444							19,169	
Columbia 38 53 91 2.978 2.960 Desite 5.283 3.354 8,647 10,1812 12.479 2 Desito 55 1.2 67 1.541 1.495 2 Divie 0 1.8 1.8 8.335 3.354 1.350 1.350 Divie 239 1.89 4.242 2.755 4.2,475 4.221 1.75 Frankin 3.8 57 95 1.099 6.03 3.35 3.354 4.221 1.75 3.56 1.35 1.269 9.01 4.331 4.221 1.0 5.3 5.3 3.320 5.3 3.320 5.3 3.30 4.334 4.10 5.1 6.6 1.11 1.12 8.453 1.421 4.44 1.49 1.31 3.131 3.4 1.057 6.5 3.930 1.444 1.4660 7.644 1.428 5.4543 1.442 1.444 1.4660 7.644 1.42650 7.644 <td>•</td> <td></td> <td></td> <td></td> <td></td> <td></td> <td>19,875</td>	•						19,875	
Dade 5.233 3.354 8.647 10.1812 124.779 2 Desto 0 18 18 838 336 Divie 0 18 18 838 336 Divie 239 189 428 21.395 1.3509 Figher 104 42 146 1.1975 4.2475 6.5643 Gadsden 67 351 4.38 3.419 2.557 Gadsden Gadsden 67 351 4.38 3.419 2.557 Gadsden 6.01 11 12 4.70 4.40 Gulf 50 85 1.35 1.268 9.01 Hillshore 4.00 5.13 6.66 1.17 6.609 2.901 Hillshore 4.01 5.14 6.64 1.17 6.609 2.801 Hillshore 1.1 1.25 6.66 1.059 1.1 1.1 1.26 1.1 1.1 1.26 1.1 1.1 1.26 1.1							59,430	
Destor 155 12 67 1.541 1.445 Divie 0 18 18 838 336 Duval 550 2.205 2.755 42.475 55.463 Exambia 239 189 428 21.395 13.509 Fingler 104 42 146 11.975 4.221 Franklin 38 57 95 1.099 803 Gadsden 87 531 438 3.419 2.557 Glades 1 11 12 4.70 4.30 Gulf 50 85 1.35 1.669 9.01 Hamilton 76 1.34 4.10 519 8.63 Hendry 1.2 1.5 66 1.01 1.4609 2.891 Highends 5.1 6.6 1.07 1.4609 1.33 1.27 Highends 5.1 6.6 1.073 1.413 1.261 1.14 1.673 <td></td> <td></td> <td></td> <td></td> <td></td> <td></td> <td>5,938</td>							5,938	
Dike 0 18 18 838 836 Dival 550 2.205 2.475 55.427 55.447 Escambia 239 1.89 428 2.1395 1.3509 Fingler 1040 42 1.46 1.1975 4.221 Frankin 38 57 95 1.099 803 Gadsden 87 351 438 3.419 2.557 Glichrst 0 54 54 828 829 Glichrst 0 54 421 470 430 Guif 50 85 1.35 1.269 901 Hamiton 76 334 410 519 826 Hendro 14 169 213 10.132 8.587 Hilsbrorough 1.334 1.270 2.604 54.288 54.937 1 Hilsbrorough 1.34 1.270 2.604 1.860 7.614 1.728 1.619 <							226,591	
Daval 550 2.205 2.755 42.475 55.463 Escambia 239 189 428 21.395 13.509 Fingler 104 422 146 11.975 4.221 Franklin 38 57 955 1.099 803 Gadsden 87 351 4.38 3.419 2.557 Gidid 50 855 1.353 1.269 901 Hamiton 76 334 4.100 533 920 Hendry 12 15 2.77 1.361 1.142 Hendry 12 15 2.77 1.361 1.142 Hendry 12 15 2.77 1.361 1.142 Highands 51 66 1.17 6.602 2.891 Highands 53 3.31 3.41 1.055 66 1.059 3.419 Jackson 138 52 3.604 1.073 1.419 1.619							3,036	
Escambia 229 189 428 21.36 13.509 Frankin 38 57 95 1.099 803 Grankin 87 351 438 8.419 2.557 Gilchrist 0 54 458 8.29 901 Gilchrist 0 54 458 1.26 901 Hamilton 76 334 410 519 826 Hamilton 76 334 410 519 826 Hendry 12 15 27 1.361 1.142 Hendry 12 15 27 1.361 1.42 Highands 51 66 117 6.609 2.891 1 Highands 13 3.21 3.41 1.037 908 1 Jackson 11 55 66 1069 1.073 1 Jackson 11 55 66 1.099 1.073 1							1,174 97,938	
Fingler 104 42 146 11975 4.221 Gradsden 87 351 438 3.419 2.557 Glades 1 111 12 470 430 Gudt 50 853 1.269 901 Hamilton 76 3.34 4.40 513 8.26 Hardee 7 1.23 1.30 663 9.01 Hendron 4.4 1.69 2.13 1.142 1.442 Hendron 4.4 1.69 2.13 1.142 1.442 Hendron 4.4 1.69 2.13 1.013 2.887 Hillsbrorugin 1.33 3.1 3.44 1.057 9.08 1.414 Hendron 1.8 62 400 4.33 3.19 1.444 Lake 2.89 8.44 1.20 6.7705 3.191 1.447 Lafsett 1.860 1.728 1.875 1.761 1.4975 1.427 </td <td></td> <td></td> <td></td> <td>-</td> <td></td> <td></td> <td>34,904</td>				-			34,904	
Framklin 38 57 95 1.09 2.03 Galders 0 54 54 828 829 Gildrist 0 54 54 828 829 Guld 50 85 1.35 1.269 901 Guld 50 85 1.35 1.269 901 Haritke 7 1.23 1.00 653 900 Hendry 12 1.5 2.7 1.361 1.422 Herndry 12 1.5 2.7 1.361 1.422 Herndry 1.2 1.66 1.17 6.60 2.891 Highands 51 66 1.01 5.66 1.039 3.419 Holmes 3 3.1 3.4 1.032 3.419 1.0132 Laferson 1.1 55 66 1.039 3.419 1.0132 Laferson 1.1 55 66 1.039 3.191 1.247							16,196	
Gadsdein 87 351 438 3.419 2.557 Giders 1 111 12 4.70 4.30 Giders 1 111 12 4.70 4.30 Gades 7 1.33 1.00 5.13 9.01 Henniton 76 3.34 4.10 5.13 9.02 Hennardo 4.4 1.68 2.13 1.0.13.2 8.567 Hernardo 4.4 1.68 2.13 1.0.13.2 8.567 Hillsborougin 1.334 1.270 2.604 5.4.258 5.937 1 Jackson 1.18 5.53 7.71 2.639 3.4.19 1.0.173 Lake 2.89 8.34 1.12.3 2.2.639 3.4.19 1.6.13 Lake 2.89 8.34 1.1.23 2.2.6.39 3.1.19 1.4.14 Lake 9.705 3.1.19 1.4.14 1.4.2.2 2.5.7.7.05 3.1.19 1.4.2.7 Manion <td>-</td> <td></td> <td></td> <td></td> <td></td> <td></td> <td>1,902</td>	-						1,902	
Glichrist 0 54 54 828 829 Guif 50 85 135 1.089 901 Hamilton 76 334 4410 519 826 Hendiy 12 15 27 1.361 1.142 Hernando 44 169 213 10.152 5.867 Highlands 51 66 117 6.609 2.891 Highlands 51 66 117 6.609 2.891 Highlands 51 66 117 6.609 2.891 Holmes 3 31 34 1.077 9.08 Jackson 18 53 7.1 2.639 3.419 Jackson 11 55 66 1.059 1.073 Lafsetta 28 83 1.123 22.244 25.532 Lee 976 3.44 1.320 57.705 31.131 Lake 289 834							5,976	
Glades 1 11 12 470 430 Guif 50 85 135 1.269 901 Handee 7 123 130 653 920 Hendry 12 15 271 1,361 1,142 Hernando 44 169 213 10,132 8.587 Hillsborough 1.334 1.270 2.604 54.283 54.937 1 Holmes 3.31 .344 1.057 906 1.0168 7.614 Jackson 118 55 66 1.059 1.013 1.344 Jackson 118 62 80 639 319 1.123 Lew 289 834 1.123 22.244 25.532 1.660 Lew 976 3.44 1.320 57.705 3.1.91 1.741 Lew 1660 1.068 1.724 1.785 1.6417 1.678 1.6417 Lew							1,657	
Guif 50 85 135 1.269 901 Hardee 7 123 130 653 920 Hendry 12 15 27 1.361 1.142 Hendry 12 15 27 1.361 1.142 Hendry 13 1.23 8.587 1 Highlands 51 66 117 6.690 2.891 Highlands 51 66 117 6.690 2.891 Holmes 3 31 34 1.077 9.08 1 Ideferson 11 55 66 1.059 3.419 Lafsyste 18 62 80 6.33 3.19 Lafsyste 18 62 80 6.33 3.19 Lake 289 834 1.123 22.244 25.53 Lee 976 3.44 1.320 5.77.05 3.1.191 Lew 16.068 1.728 1.87.57							900	
Hamilton T6 334 410 519 826 Hardee 7 123 130 663 920 Hendry 12 15 27 1,361 1,142 Hernando 44 169 213 10,132 8,557 Hillsborough 1,334 1,270 2,604 54,288 54,937 1 Holmes 3 31 344 1,057 908 1 Jackson 18 53 71 2,639 3,419 1 Jackson 18 622 80 639 3,19 1 Lafayette 18 622 80 639 3,19 1 Lefayette 18 622 80 639 3,19 1 Lefayette 18 622 80 639 3,19 1 Lefayette 18 53 1,301 22,548 1,274 1 Lefayette 14 7							2,170	
Hardee 7 123 130 663 920 Hendry 12 15 27 1,361 1,142 Hendry 12 15 27 1,361 1,142 Hendry 133 10,132 8,587 1 Highlands 51 66 117 6,609 2,891 1 Holmes 3 33 34 1,044 1,057 908 1 Holmes 3 331 344 1,057 908 1 Jackson 18 53 71 2,639 3,419 1 Jackson 18 62 80 633 319 1 Lafeyette 18 62 80 633 319 1 Lew 15 39 54 2,387 1,274 1 Levy 15 39 54 2,387 1,274 1 Mariton 348 953 1,301							1,345	
Hendry1215271.3611.142Hernando4416921310.1328.587Highands51661176.6092.891Highands1341.2702.6045.425854.9371Holmes33.113.441.0579.061Jackson18537.12.6393.4191Jackson186.637.712.6393.4191Jackson186.628.006.393.191Lafeyette186.628.006.393.191Lee9763.441.22057.70531.1911Lee9763.441.2205.7851.1741Ley421253.884.891Madion771.449.751.4271Mantee1.2443781.6192.19341.6771Marion3.489531.3012.25818.231Marion3.489531.3012.25818.231Marion3.449531.3012.2581.6371Okaloosa424124541.12607.8921Okaloosa424124541.12607.8921Okaloosa424124541.12607.8921Okaloosa424124541.12607.892							1,573	
Hernando 44 169 213 0.132 8.587 Highlands 51 66 117 6.690 2.891 Hillsborough 1.334 1.270 2.604 54.258 54.937 1 Holmes 3 31 34 1.057 908 - Indian River 125 366 491 18.650 7.614 - Jackson 18 53 7.1 2.639 3.419 - Jefferson 11 55 66 1.059 1.073 - Lake 289 834 1.232 2.244 25.532 - Lev 15 39 54 2.387 1.274 - Levy 15 39 54 2.387 1.274 - Madison 7 7 14 975 1.427 - Marine 1.241 378 1,619 2.1934 16.773 5.917 <td< td=""><td></td><td></td><td></td><td></td><td></td><td></td><td>2,503</td></td<>							2,503	
Highands 51 66 117 6.009 2.891 Hillsborough 1,334 1.270 2,604 54,258 54,937 1 Holmes 3 31 34 1,057 908 1 Jackson 118 53 71 2,639 3,419 1 Jackson 118 55 66 1,059 1,073 1 Lafyette 18 622 80 639 319 1 Lafyette 18 622 80 639 319 1 Lean 660 1,068 1,728 1,757 1,7611 1 Lew 15 39 54 2,387 1,274 1 Leon 660 1,068 1,619 21,934 16,78 1 Marian 1,241 378 1,619 21,934 16,78 1 Marian 1,241 378 1,619 21,934 1,630 1	,						18,719	
Hillsborugh 1,334 1,270 2,604 54,258 54,937 1 Holmes 3 31 34 1,057 908 1 Indian River 125 366 491 18,650 7,614 1 Jackson 18 53 71 2,639 3,419 1 Jackson 18 62 800 639 319 1 Lafeyette 18 62 800 639 319 1 Lee 976 344 1,220 57,705 31,191 1 Lee 976 344 1,230 57,705 31,191 1 Leev 15 39 54 2,387 1,274 1 Mation 7 7 14 975 1,427 1 Marion 348 953 1,301 22,558 18,237 1 Marion 132 849 981 6,737 5,917 0							9,500	
Holmes 3 31 34 1,057 908 Indian River 125 366 491 18,650 7,614 Jackson 11 55 66 1,059 1,073 Lafyette 18 62 80 639 319 Lake 289 834 1,123 22,244 25,532 Lee 976 344 1,320 57,705 31,191 Leon 660 1,068 1,728 18,757 17,611 Levy 15 39 54 2,387 1,274 Mation 7 7 14 975 1,427 Marion 348 953 1,301 22,588 18,237 Marion 145 2,87 432 1,813 8,504 Monroe 39 2,444 2,856 1,413 4,767 Nassau 132 849 981 6,737 5917 Okalcohbee 364 36	-						109,195	
Jackson 18 53 71 2.639 3.419 Jefferson 11 55 66 1.059 1.073 Lafyette 18 62 80 633 3.19 Lake 289 834 1,123 22,244 25,532 Lee 976 3.44 1,230 57,705 31,191 Leon 660 1,068 1,728 18,757 17,611 Levy 15 39 54 2,387 1,274 Maison 7 7 144 975 1,427 Manatee 1,241 378 1,619 21,934 16,778 Marin 145 267 432 18,813 8,504 Monroe 39 244 283 4,319 4,767 Nassau 132 849 981 6,737 5,917 Okalosa 42 412 454 11,260 7,892 Okeechobee 366	U U						1,965	
Jackson 18 53 71 2.639 3.419 Jefferson 11 55 66 1.059 1.073 Lafyette 18 62 80 633 3.19 Lake 289 834 1,123 22,244 25,532 Lee 976 3.44 1,230 57,705 31,191 Leon 660 1,068 1,728 18,757 17,611 Levy 15 39 54 2,387 1,274 Maison 7 7 144 975 1,427 Manatee 1,241 378 1,619 21,934 16,778 Marin 145 267 432 18,813 8,504 Monroe 39 244 283 4,319 4,767 Nassau 132 849 981 6,737 5,917 Okalosa 42 412 454 11,260 7,892 Okeechobee 366	Indian River	125	366	491	18,650	7,614	26,264	
Lafayette 18 62 80 639 319 Lake 289 834 1,123 22,244 25,532 Lee 976 344 1,320 57,705 31,191 Leon 660 1,068 1,728 18,757 17,611 Levy 15 39 554 2,387 1,274 Lberty 4 21 25 358 498 Madison 7 7 144 975 1,427 Manatee 1,214 378 1,619 21,934 16,778 Martin 145 287 452 18,813 8,504 Morroe 39 244 283 4,319 4,767 Nassau 132 849 981 6,737 5,917 Okatosa 42 412 454 11,260 7,892 Okechobee 364 400 2,194 1,613 5,235 1 Oscaola 688<	Jackson	18	53	71	2,639	3,419	6,058	
Lake 289 834 1,123 22,244 25,532 Lee 976 344 1,320 57,705 31,191 Leon 660 1,068 1,728 18,757 17,611 Levy 15 39 54 2,387 1,274 Liberty 4 21 25 358 498 Madison 7 77 144 975 1,427 Mantee 1,241 378 1,619 21,934 16,778 Marin 145 287 432 18,813 8,504 Morroe 39 244 283 4,319 4,767 Nassau 132 849 981 6,737 5917 Okacosa 42 412 454 11,260 7,892 Okacobabe 364 36 400 2,194 1,613 Orage 1,184 1,483 2,667 46,413 55,235 1 Osceola <t< td=""><td>Jefferson</td><td>11</td><td>55</td><td>66</td><td>1,059</td><td>1,073</td><td>2,132</td></t<>	Jefferson	11	55	66	1,059	1,073	2,132	
Lee 976 344 1,320 57,705 31,191 Leon 660 1,068 1,728 18,757 17,611 Levy 15 39 554 2,387 1,274 Liberty 4 21 25 358 498 Madison 7 7 144 975 1,427 Manatee 1,241 378 1,619 21,934 46,778 Marito 348 953 1,301 22,558 18,237 Marito 145 287 432 18,813 8,504 Monroe 39 244 283 4,319 4,767 Nassau 132 849 981 6,737 5,917 Okaloosa 42 1,026 7,892 0 Okaechobee 366 400 2,194 1,613 Orange 1,184 1,483 2,667 46,413 55,235 1 Osceola 668 1,094	Lafayette	18	62	80	639	319	958	
Leon 660 1,068 1,728 18,757 17,611 Levy 15 39 54 2,387 1,274 Liberty 4 21 25 358 498 Matison 7 7 1,44 975 1,427 Mantee 1,241 378 1,619 21,934 16,778 Marion 348 953 1,301 22,558 18,237 Martin 145 287 432 18,813 8,504 Monroe 39 244 283 4,319 4,767 Nassau 132 849 981 6,737 5,917 Okaloosa 42 412 454 11,260 7,892 Okechobee 364 36 400 2,194 1,613 Orarge 1,184 1,483 2,667 46,413 55,235 1 Oscola 668 426 1,094 12,437 11,403 OutO'State <td>Lake</td> <td>289</td> <td>834</td> <td>1,123</td> <td>22,244</td> <td>25,532</td> <td>47,776</td>	Lake	289	834	1,123	22,244	25,532	47,776	
Levy1539542.3871.274Liberty42125358498Madison771449751.427Manatee1.2413781.61921.93416.778Martin3489531.30122.55818.237Martin14528743218.8138.504Monroe392442834.3194.767Nassau1328499816.7375917Okalosa42241245411.2607.892Okeechobee364364002.1941.613Orange1.1841.4832.66746.41355.2351Osceola6684261.09412.43711.4030Out-Of-State3966421.03846.16019.8162Palm Beach8851.7752.660125.22695.7832Palsco44338872.3573.01416.1001Putham71751463.6851.9971Santa Rosa77812.6923.27052.50449.3381Santa Rosa781.211.991.23218.4815Santa Rosa781.211.992.3218.4815Santa Rosa609991.05927.02918.3205Sumter32725858520.1676.5725Suwanne	Lee	976	344	1,320	57,705	31,191	88,896	
Liberty42125358498Madison77149751.427Manatee1.2413781.61921,93416,778Marion3489531.30122,55818,237Martin14528743218,8138,504Monroe392442834,3194,767Nassau1328499816,7375,917Okalcosa4241245411,2607,892Okeechobee364364002,1941,613Orange1.1841.4832,66746,41355,2351Osceola6684261,09412,43711,4030Out-Of-State3966421,03846,16019,816Palm Beach8851,7752,660125,22695,7832Pasco4837201,20327,97818,686160Pinellas5782,6923,27052,50449,3381Polk1,4638872,35033,01416,100161Putam71751463,6851,9975Sarasota64323287534,31125,626Seminole5451,0431,58816,81527,304St. Johns609991,05927,02918,320St. Lucie19924043920,1076,572Suwannee10151	Leon			-			36,368	
Madison 7 7 14 975 $1,427$ Marian $1,241$ 378 $1,611$ $21,934$ $16,778$ Marion 348 975 $1,301$ $22,958$ $18,237$ Martin 145 287 432 $18,813$ $8,504$ Morroe 39 244 283 $4,319$ $4,767$ Nassau 132 849 981 $6,737$ $5,917$ Okalosa 42 412 454 $11,260$ $7,892$ Okacobac 668 426 $1,094$ $12,437$ $11,403$ Orange $1,184$ $1,483$ $2,667$ $46,413$ $55,235$ 1 Osceola 668 426 $1,094$ $12,437$ $11,403$ $20,5783$ 2 Out-Of-State 396 642 $1,038$ $46,160$ $19,816$ 991 $23,226$ $95,783$ 2 Palm Beach 885 $1,775$ $2,660$ $125,226$ $95,783$ 2 2 Pasco 483 720 $1,203$ $27,798$ $18,686$ 100 Pinellas 578 $2,692$ $3,270$ $52,504$ $49,338$ 1 Polk $1,463$ 887 $2,320$ $33,014$ $16,100$ 7 Santa Rosa 60 999 $1,559$ $27,029$ $18,320$ Santa Rosa 60 999 $1,559$ $27,029$ $18,320$ Suther 327 258 585 $20,167$ 6572 Suwannee 101	•						3,661	
Manatee 1,241 378 1,619 21,934 16,778 Marion 348 953 1,301 22,558 18,237 Martin 145 287 432 18,813 8,504 Monroe 39 244 283 4,319 4,767 Nassau 132 849 981 6,737 5,917 Okaloosa 42 412 454 11,260 7,892 Okeechobee 364 36 400 2,194 1,613 Orange 1,184 1,483 2,667 46,413 55,235 1 Osceola 668 426 1,094 12,437 11,403 0ut-0f-State 396 642 1,038 46,160 19,816 Plam Beach 985 1,775 2,660 125,226 95,783 2 Pain Beach 578 2,692 3,270 52,504 49,338 1 Polk 1,463 887 2,350 33,014 16,100<	-						856	
Marion 348 953 1,301 22,558 18,237 Martin 145 287 432 18,813 8,504 Monroe 39 244 283 4,319 4,767 Nassau 132 849 981 6,737 5,917 Okaloosa 42 412 454 11,260 7,892 Okeechobee 364 36 400 2,194 1,613 Orange 1,184 1,483 2,667 46,413 55,235 1 Oraceola 668 426 1,094 12,437 11,403 0 Out-Of-State 396 642 1,038 46,160 19,816 9 Palm Beach 855 1,775 2,660 125,226 95,783 2 Pasco 433 720 1,203 27,978 18,686 9 Pinellas 578 2,210 53,014 16,100 9 Pasta Rosa 78 121 </td <td></td> <td></td> <td></td> <td></td> <td></td> <td></td> <td>2,402</td>							2,402	
Martin 145 287 432 18,813 8,504 Monroe 39 244 283 4,319 4,767 Nassau 132 849 981 6,737 5,917 Okaloosa 42 412 454 11,260 7,892 Okeechobee 364 36 400 2,194 1,613 Orange 1,184 1,483 2,667 46,413 55,235 1 Osceola 668 426 1,094 12,437 11,403 0 Out-Of-State 396 6422 1,038 46,160 19,816 9 Palm Beach 885 1,775 2,660 125,226 95,783 2 Pasco 483 720 1,203 27,978 18,686 1 Plinellas 578 2,692 3,270 52,504 49,338 1 Sarta Rosa 78 121 199 12,231 8,481 Sarasota Sar							38,712	
Monroe 39 244 283 4,319 4,767 Nassau 132 849 981 6,737 5,917 Okaloosa 42 412 454 11,260 7,892 Okeechobee 364 36 400 2,194 1,613 Orange 1,184 1,483 2,667 46,413 55,235 1 Osceola 668 426 1,094 12,437 11,403 0 Out-Of-State 396 642 1,038 46,160 19,816 9 Palm Beach 885 1,775 2,660 125,226 95,783 2 Pasco 483 720 1,203 27,978 18,686 9 Pinellas 578 2,692 3,270 52,504 49,338 1 Polk 1,463 887 2,350 33,014 16,100 9 Putnam 71 75 146 3,685 1,997 5							40,795	
Nassau 132 849 981 6,737 5,917 Okaloosa 42 412 454 11,260 7,892 Okeechobee 364 36 400 2,194 1,613 Orange 1,184 1,483 2,667 46,413 55,235 1 Osceola 668 426 1,094 12,437 11,403 0 Out-Of-State 396 642 1,038 46,160 19,816 9 Palm Beach 885 1,775 2,660 125,226 95,783 2 Pasco 483 720 1,203 27,978 18,686 9 Polk 1,463 887 2,350 33,014 16,100 9 Putnam 71 75 146 3,685 1,997 Sarasota 643 232 875 34,311 25,626 5 5 5 5 5 5 5 5 5 5 5 5 <td< td=""><td></td><td></td><td></td><td></td><td></td><td></td><td>27,317</td></td<>							27,317	
Okaloosa 42 412 454 11,260 7,892 Okaechobee 364 36 400 2,194 1,613 Orange 1,184 1,483 2,667 46,413 55,235 1 Osceola 668 426 1,094 12,437 11,403 0 Out-Of-State 396 642 1,038 46,160 19,816 1 Palm Beach 885 1,775 2,660 125,226 95,783 2 Pasco 483 720 1,203 27,978 18,686 1 Pinellas 578 2,692 3,270 52,504 49,338 1 Polk 1,463 887 2,350 33,014 16,100 1 Putnam 71 75 146 3,685 1,997 1 Sarasota 643 232 875 34,311 25,626 1 St. Johns 60 999 1,059 27,029 18,320 <td></td> <td></td> <td></td> <td></td> <td></td> <td></td> <td>9,086</td>							9,086	
Okeechobee 364 36 400 2,194 1,613 Orange 1,184 1,483 2,667 46,413 55,235 1 Osceola 668 426 1,094 12,437 11,403 0 Out-Of-State 396 642 1,038 46,160 19,816 9 Palm Beach 885 1,775 2,660 125,226 95,783 2 Pasco 483 720 1,203 27,978 18,686 9 Polk 1,463 887 2,350 33,014 16,100 9 Putnam 71 75 146 3,685 1,997 3 Santa Rosa 78 121 199 12,321 8,481 5 Sarasota 643 232 875 34,311 25,626 5 Seminole 545 1,043 1,588 16,815 27,304 5 St. Johns 60 999 1,059 27,029							12,654	
Orange 1,184 1,483 2,667 46,413 55,235 1 Osceola 668 426 1,094 12,437 11,403 0 Out-Of-State 396 642 1,038 46,160 19,816 0 Palm Beach 885 1,775 2,660 125,226 95,783 2 Pasco 483 720 1,203 27.978 18,686 0 Pinellas 578 2,692 3,270 52,504 49,338 1 Polk 1,463 887 2,350 33,014 16,100 0 Putnam 71 75 146 3,685 1,997 5 Santa Rosa 78 121 199 12,321 8,481 0 Sarasota 643 232 875 34,311 25,626 5 Seminole 545 1,043 1,588 16,815 27,304 5 Sumer 327 258 585							19,152	
Osceola 668 426 1,094 12,437 11,403 Out-Of-State 396 642 1,038 46,160 19,816 Palm Beach 885 1,775 2,660 125,226 95,783 2 Pasco 483 720 1,203 27,978 18,686 7 Pinellas 578 2,692 3,270 52,504 49,338 1 Polk 1,463 887 2,350 33,014 16,100 7 Putnam 71 75 146 3,685 1,997 7 Santa Rosa 78 121 199 12,321 8,481 7 Sarasota 643 232 875 34,311 25,626 7 Seminole 545 1,043 1,588 16,815 27,304 7 St. Johns 60 999 1,059 27,029 18,320 7 Summer 327 258 585 20,167 6,572 <td></td> <td></td> <td></td> <td></td> <td></td> <td></td> <td>3,807</td>							3,807	
Out-Of-State 396 642 1,038 46,160 19,816 Palm Beach 885 1,775 2,660 125,226 95,783 2 Pasco 483 720 1,203 27,978 18,686 7 Pinellas 578 2,692 3,270 52,504 49,338 1 Polk 1,463 887 2,350 33,014 16,100 1 Putnam 71 75 146 3,685 1,997 5 Santa Rosa 78 121 199 12,321 8,481 1 Sarasota 643 232 875 34,311 25,626 5 Seminole 545 1,043 1,588 16,815 27,304 5 St. Johns 60 999 1,059 27,029 18,320 5 Sumter 327 258 585 20,167 6,572 5 Suwannee 101 51 152 2,850	-						101,648	
Palm Beach 885 1,775 2,660 125,226 95,783 2 Pasco 483 720 1,203 27,978 18,686 1 Pinellas 578 2,692 3,270 52,504 49,338 1 Polk 1,463 887 2,350 33,014 16,100 1 Putnam 71 75 146 3,685 1,997 1 Santa Rosa 78 121 199 12,321 8,481 1 Sarasota 643 232 875 34,311 25,626 1 Seminole 545 1,043 1,588 16,815 27,304 1 1 St. Johns 60 999 1,059 27,029 18,320 1							23,840	
Pasco4837201,20327,97818,686Pinellas5782,6923,27052,50449,3381Polk1,4638872,35033,01416,1001Putnam71751463,6851,997Santa Rosa7812119912,3218,481Sarasota64323287534,31125,626Seminole5451,0431,58816,81527,304St. Johns609991,05927,02918,320St. Lucie19924043920,20014,679Sumter32725858520,1676,572Suwannee1015111522,8501,806Union414441448570556Unknown2526511,566813Volusia322286660838,45023,380Wakulla872453322,4751,781Watton1035756786,0143,194				-			65,976	
Pinellas5782,6923,27052,50449,3381Polk1,4638872,35033,01416,100Putnam71751463,6851,997Santa Rosa7812119912,3218,481Sarasota64323287534,31125,626Seminole5451,0431,58816,81527,304St. Johns609991,05927,02918,320Sumter32725858520,1676,572Suwannee101511522,8501,806Taylor25312541,5901,013Union4144148570556Volusia32228660838,45023,380Wakulla872453322,4751,781Walton1035756786,0143,194							221,009 46,664	
Polk1,4638872,35033,01416,100Putnam71751463,6851,997Santa Rosa7812119912,3218,481Sarasota64323287534,31125,626Seminole5451,0431,58816,81527,304St. Johns609991,05927,02918,320St. Lucie19924043920,20014,679Sumter32725858520,1676,572Suwannee101511522,8501,806Taylor25312541,5901,013Union4144148570556Unknown2526511,566813Volusia32228660838,45023,380Wakulla872453322,4751,781Walton1035756786,0143,194								
Putnam71751463,6851,997Santa Rosa7812119912,3218,481Sarasota64323287534,31125,626Seminole5451,0431,58816,81527,304St. Johns609991,05927,02918,320St. Lucie19924043920,20014,679Sumter32725858520,1676,572Suwannee101511522,8501,806Taylor25312541,5901,013Union4144148570556Unknown2526511,566813Volusia32228660838,45023,380Wakulla872453322,4751,781Walton1035756786,0143,194							101,842 49,114	
Santa Rosa7812119912,3218,481Sarasota64323287534,31125,626Seminole5451,0431,58816,81527,304St. Johns609991,05927,02918,320St. Lucie19924043920,20014,679Sumter32725858520,1676,572Suwannee1015111522,8501,806Taylor25312541,5901,013Union414441488570556Unknown2526511,566813Volusia32228660838,45023,380Wakulla872453322,4751,781Walton1035756786,0143,194						,	5,682	
Sarasota64323287534,31125,626Seminole5451,0431,58816,81527,304St. Johns609991,05927,02918,320St. Lucie19924043920,20014,679Sumter32725858520,1676,572Suwannee101511522,8501,806Taylor25312541,5901,013Union4144148570556Unknown2526511,566813Volusia32228660838,45023,380Wakulla872453322,4751,781Walton1035756786,0143,194							20,802	
Seminole5451,0431,58816,81527,304St. Johns609991,05927,02918,320St. Lucie19924043920,20014,679Sumter32725858520,1676,572Suwannee1015111522,8501,806Taylor25312541,5901,013Union4144148570556Unknown2526511,566813Volusia32228660838,45023,380Wakulla872453322,4751,781Walton1035756786,0143,194							59,937	
St. Johns609991,05927,02918,320St. Lucie19924043920,20014,679Sumter32725858520,1676,572Suwannee101511522,8501,806Taylor25312541,5901,013Union4144148570556Unknown2526511,566813Volusia32228660838,45023,380Wakulla872453322,4751,781Walton1035756786,0143,194							44,119	
St. Lucie19924043920,20014,679Sumter32725858520,1676,572Suwannee101511522,8501,806Taylor25312541,5901,013Union4144148570556Unknown2526511,566813Volusia32228660838,45023,380Wakulla872453322,4751,781Walton1035756786,0143,194							45,349	
Sumter32725858520,1676,572Suwannee101511522,8501,806Taylor25312541,5901,013Union4144148570556Unknown2526511,566813Volusia32228660838,45023,380Wakulla872453322,4751,781Walton1035756786,0143,194							34,879	
Suwannee101511522,8501,806Taylor25312541,5901,013Union4144148570556Unknown2526511,566813Volusia32228660838,45023,380Wakulla872453322,4751,781Walton1035756786,0143,194							26,739	
Taylor25312541,5901,013Union4144148570556Unknown2526511,566813Volusia32228660838,45023,380Wakulla872453322,4751,781Walton1035756786,0143,194							4,656	
Union4144148570556Unknown2526511,566813Volusia32228660838,45023,380Wakulla872453322,4751,781Walton1035756786,0143,194							2,603	
Unknown2526511,566813Volusia32228660838,45023,380Wakulla872453322,4751,781Walton1035756786,0143,194							1,126	
Volusia32228660838,45023,380Wakulla872453322,4751,781Walton1035756786,0143,194							2,379	
Wakulla872453322,4751,781Walton1035756786,0143,194							61,830	
Walton 103 575 678 6,014 3,194							4,256	
							9,208	
							2,275	
					· · · · · · · · · · · · · · · · · · ·		2,293,883	