COVID-19: vaccine summary

Vaccination data through Feb 17, 2021 as of Feb 18, 2021 at 12:05 AM

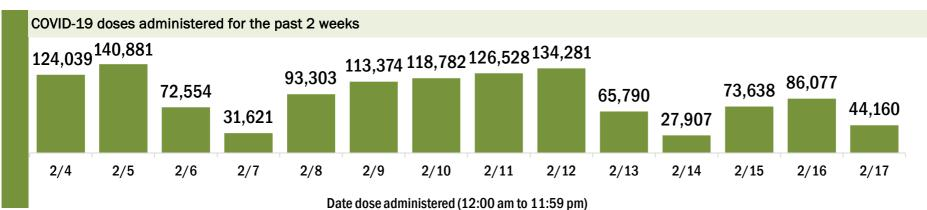
Data in this report are provisional and subject to change.

Data in this summary pertain to COVID-19 vaccines approved by the U.S. Food and Drug Administration and have been issued an Emergency Use Authorization. These data summarize the number of people who have received either their first dose or have completed the series for a COVID-19 vaccine. A person can only be counted in one category, first dose or series complete. After individuals receive their second dose, they are moved from the first dose column to the series completed column.

COVID-19 doses administered in Florida				
Doses administered	3,783,965			
Total number of doses of the COVID-19 vaccine that have Florida.	been administered in			

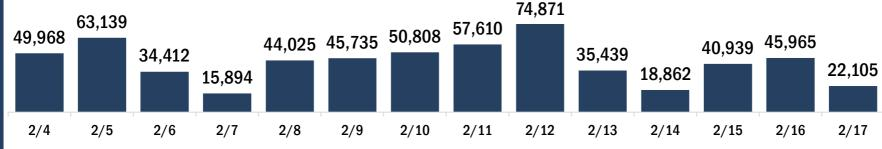
Persons vaccinated for COVID-19 in Florida					
Total people vaccinated	2,551,882				
First dose	1,319,799				
Series completed	1,232,083				
First dose: received their first dose of the COVI Series complete: received all recommended d be considered fully immunized.					

Demographic summary	First dose	Series	Total people			
	That dose	complete	vaccinated			
Age group	1,319,799	1,232,083	2,551,882			
16-24 years	12,752	18,156	30,908			
25-34 years	31,989	68,180	100,169			
35-44 years	41,255	83,622	124,877 153,922 220,977 1,062,764			
45-54 years	55,539	98,383				
55-64 years	99,684	121,293				
65-74 years	598,255	464,509				
75-84 years	356,860	267,560	624,420			
85+ years	123,465	110,380	233,845			
Race	1,319,799	1,232,083	2,551,882			
American Indian/Alaskan	4,801	4,407	9,208			
Black	74,895	63,670	138,565			
Other	117,421	187,472	304,893			
Unknown	299,088	132,836	431,924			
White	823,594	843,698	1,667,292			
Other race includes Asian, native Hawaiian/Pacific Islander, or other.						
Ethnicity	1,319,799	1,232,083	2,551,882			
Hispanic	111,917	120,741	232,658			
Non-Hispanic	550,208	681,749	1,231,957			
Unknown	657,674	429,593	1,087,267			
Gender	1,319,799	1,232,083	2,551,882			
Female	750,746	721,088	1,471,834			
Male	561,008	509,240	1,070,248			
Unknown	8,045	1,755	9,800			



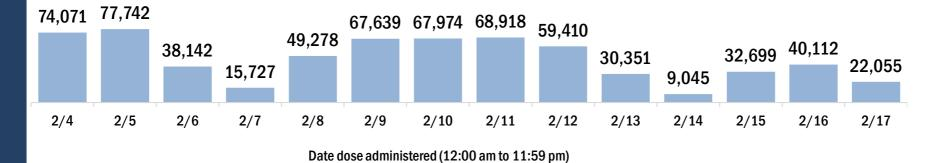
Persons vaccinated for COVID-19 for the past 2 weeks

Number of persons who received their first dose of the COVID-19 vaccine



Date dose administered (12:00 am to 11:59 pm)

Number of persons who received their second dose and completed the COVID-19 vaccine series



COVID-19: vaccine summary

Vaccination data through Feb 17, 2021 as of Feb 18, 2021 at 12:05 AM

Data in this report are provisional and subject to change.

Data in this summary pertain to COVID-19 vaccines approved by the U.S. Food and Drug Administration and have been issued an Emergency Use Authorization. These data summarize the number of people who have received either their first dose or have completed the series for a COVID-19 vaccine. A person can only be counted in one category, first dose or series complete. After individuals receive their second dose, they are moved from the first dose column to the series completed column.

County of residence	category, mot dose or series	Yesterday (Feb 17)		goo, they are moved he	Cumulative		
Southly Or Functionism Mark Group Mark				Total people			Total people
Machas 100 672 772 17,588 28,377 43,985 158 168 168 144 80 1,161 1,177 2,338 189 216 249 466 19,034 7,946 19,080	County of residence	First dose			First dose		
Baler 16	Alachua	100			17,588		
Brednord 45 6 51 1.388 1.082 2.440 Broward 2,035 2,360 4.415 92,314 124,487 21,6.001 Broward 2,035 2,360 4.415 92,314 124,487 21,6.001 Claribut 382 20 87 13 13 22 8.714 26,530 Claribut 383 20 87 11,022 8.714 26,530 Claribut 385 20 87 11,023 8.714 26,530 Claribut 20 87 11,025 8.714 26,00 Claribu			44		·	1,177	
Breward 249	•		249		·	· ·	-
Broward 2,055 2,360 4,415 92,314 124,487 216,801 1760							
Caheloulu 37 95 132 553 1,136 1,789 Circus 138 82 909 577 17,922 8,714 26,636 Circus 112 31 143 11,783 9,617 21,400 Circus 112 31 143 11,783 9,617 21,400 Circus 112 31 143 11,783 9,617 21,400 Circus 28 5 5 632 46,544 20,934 67,548 20,000 Circus 112 12,490 23,602 Circus 28 5 5 632 46,544 20,934 67,548 20,000 Circus 11,112 12,490 23,602 Circus 11,112 12,490 24,605 Circus 11,112 12,490 24,490 2					· ·	· ·	
Charlotte 388 209 577 17.922 8.714 26,836 Citrus 112 31 143 11,783 8.817 21,400 Citrus 335 260 595 11.312 12,490 23,802 Collumbia 76 25 51 2,431 3.700 6.131 Collumbia 76 25 20 20 20 20 20 20 20							
Otrus 112 31 143 11,783 9,817 21,400 Collor 935 200 955 11,312 12,400 23,802 20,604 67,868 Collor 297 385 632 46,944 20,924 67,868 Dade 1,918 2,077 3,995 110,815 139,689 26,500 Diss 2 14 16 244 13,793 3,600 3,600 Diss 2 13 16 74 1,603 1,575 3,628 Diss 2 14 16 242 299 55,71 3,031 1,058 Eastmills 418 226 63 12,229 55,51 1,058 Flager 3 18 22 63 12,229 55,55 1,045 Gloride 1 7 8 545 540 1,005 Glorid 20 1 7 8 545 460							•
Cloy							-
Colifor 297 335 632 46,944 20,924 67,868 Columbia 26 25 51 24,941 3,707 6,131 Dude 1918 2,077 3,995 110,815 136,869 250,504 Dixio 2 14 16 848 807 1,655 Dixio 2 14 16 848 807 1,655 Promotion 2 14 16 848 807 1,655 Flagref 31 13 50 63 12,226 515 515 19,725 37,256 Flagref 31 17 260 3,170 3,033 2,833 1,942 6,043 1,943 4,44 4,44 1,942 1,943 4,44 4,44 1,943 1,44 4,44 1,943 1,44 4,44 1,944 1,44 1,44 1,44 1,44 1,44 1,44 1,44 1,44 1,44 1,44 1,44 1,44 <td></td> <td></td> <td></td> <td></td> <td>· ·</td> <td>· · · · · · · · · · · · · · · · · · ·</td> <td>•</td>					· ·	· · · · · · · · · · · · · · · · · · ·	•
Columbia 26 25 51 2,421 3,700 6,131 Destot 158 16 74 1,693 1.575 3,268 Divie 2 14 16 84 807 3,268 Dival 518 1,331 1,849 42,007 63,991 105,598 Escambia 418 226 644 21,279 15,977 37,256 Flugher 31 32 63 12,226 5,815 16,041 Funder 31 32 63 12,226 5,815 16,041 Farmblin 13 50 68 3,179 3,693 85 1,644 Carbana 3 17 88 3,171 3,093 4,128 1,041 Galif 240 1 241 1,407 1,043 2,450 Humaton 42 9 1,277 451 949 1,040 Heratil 240 1 241							
Deefect					·	· ·	
Divis 2	Dade	1,918	2,077	3,995	110,815	139,689	-
Duval	Desoto						-
Escambia 418 226 644 21,779 16,977 37,256 Flagler 31 32 63 12,226 5,815 18,041 Franklin 13 50 63 989 953 1,942 63 626 63 63 989 953 1,942 63 63 63 63 63 63 63 6							•
Flagler							-
Franklin					· ·		-
Gedsden					,		
Glichrist 13 75 88 751 993 1,744 Glades 1 7 8 8 545 460 1,005 Guf 240 1 1 77 8 8 545 460 1,005 Guf 240 1 241 1,407 1,043 2,450 Hamilton 42 95 137 451 1,407 1,043 2,450 Hamilton 42 12 120 132 622 1,094 1,716 Hendry 13 81 94 1,176 1,176 1,411 2,619 1,716 Hendry 13 81 94 1,176 1,411 2,619 1,716 Hendry 13 81 94 1,176 1,411 2,619 1,716 Hendry 13 81 94 1,176 1,411 1,549 9,763 21,332 Highands 30 54 84 7,753 3,219 10,972 1,979 1,971 1,971 1,972 1,971 1,9							-
Glades 1 7 8 545 460 1,005 Glif 240 1 241 1,407 1,043 2,450 Hamilton 42 95 137 451 949 1,400 Hardree 12 120 132 622 1,094 1,715 Hendry 13 81 94 1,178 1,441 2,819 Hernando 602 109 711 11,549 9,783 21,332 Highlands 30 54 84 7,753 3,219 10,972 Hillsborough 1,088 451 1,539 59,918 60,665 120,583 Holmes 1 6 7 1,047 932 1,979 Indian River 57 233 290 19,156 11,094 30,250 Jackson 6 14 20 2,555 3,610 6,175 Jackson 58 103 161 938 1,297 2,235 Lafeyetta 24 132 156 522 572 1,094 Lafe 134 365 499 27,384 29,923 57,307 Lee 286 299 585 62,837 3,803 100,699 Leon 339 335 674 15,881 22,606 38,487 Levy 18 42 60 2,579 1,598 4,177 Liberty 40 50 90 308 600 908 Madison 25 25 55 50 983 1,518 2,471 Manatee 181 192 373 23,240 20,165 43,405 Marion 1714 729 1,443 21,442 3,469 3,405 Marion 1714 196 367 18,793 11,806 30,599 Morace 92 74 166 5,150 1,234 1,893 1,991							
Gulf Hamilton 42 95 137 451 499 1,400 Hardee 12 120 132 622 1,094 1,716 Hendry 131 81 94 1,178 1,716 Hendry 131 81 94 1,178 1,716 Hendry 131 81 94 1,178 1,716 1,716 Hendry 131 81 94 1,178 1,716 1,71							
Hamilton							
Herder					·	· · · · · · · · · · · · · · · · · · ·	-
Hemando	Hardee	12	120	132	622	1,094	
Highlands 1088 451 1,539 59,918 60,665 120,583 Holmes 1 6 7 1,047 932 1,979 Indian River 57 233 290 19,156 11,094 30,250 Jackson 6 14 20 2,555 3,610 6,175 Jackson 6 14 20 2,555 3,610 6,175 Jackson 6 14 320 2,555 3,610 6,175 Jackson 58 103 161 938 1,297 2,255 Jackson 134 365 499 27,384 29,923 57,307 Jackson 134 365 499 27,384 29,923 57,307 Jackson 339 335 674 15,881 22,606 38,487 Jackson 339 335 674 15,881 22,606 38,487 Jackson 339 335 674 15,881 22,606 38,487 Jackson 339 335 59,000 308 600 908 Jackson 300 908 300 9	Hendry	13	81	94	1,178	1,441	2,619
Hilsbrough 1,088 451 1,539 5,918 60,665 120,583 1,979 Indian River 57 233 290 19,156 11,094 30,250 Jackson 6 14 20 2,565 3,610 61,175 1,979 Indian River 58 103 161 938 1,297 2,235 Lafayette 24 132 156 522 572 1,094 Lake 134 365 499 27,384 29,923 57,307 Lee 286 299 585 62,887 37,803 100,690 Leon 339 335 674 15,881 22,606 88,487 Levy 18 42 60 2,579 1,598 4,177 Liberty 40 50 90 308 600 908 Madison 25 25 50 953 1,518 2,471 Manatee 181 192 373 23,240 20,165 43,405 Marion 714 729 1,443 21,442 23,469 44,911 Martin 171 196 367 18,793 11,806 30,599 Morroe 92 74 166 5,150 5,227 10,377 Nassau 19 312 331 6,863 7,606 14,469 Markon 347 206 553 10,048 10,850 20,88 Markon 26 66 44 60 2,108 1,915 4,023 Markon 687 2,501 4,468 4,690 63,638 109,728 Oscoela 593 172 765 12,641 14,991 27,542 Out-Of-State 446 415 861 46,081 24,907 70,988 Palon 824 73,138 2,669 11,448 237,138 Pasco 922 366 1,288 33,674 21,777 55,411 Pluthan 28 59 87 3,882 2,695 6,547 5,411 1,491 27,542 2,445					•	· ·	
Holmes 1 6 7 1,047 932 1,979 Indian River 57 233 290 19156 11,094 30,250 Jackson 6 14 20 2,565 3,610 6,175 Jefferson 58 103 161 938 1,297 2,255 Lafayette 24 132 156 522 572 1,094 Lafayette 24 132 156 522 572 1,094 Lafayette 24 365 499 27,384 29,923 57,307 Lee 286 299 585 62,887 37,803 100,690 Leon 339 335 674 15,881 22,606 38,487 Levy 18 42 60 2,579 1,598 4,177 Liberty 40 50 90 308 600 908 Madison 25 25 50 933 1,518 2,471 Manatee 181 192 373 23,240 20,165 43,405 Marion 714 729 1,443 21,442 23,469 44,911 Martin 171 196 367 18,793 11,806 30,599 Monroe 92 74 166 5,150 5,227 10,377 Nassau 19 312 331 6,863 7,606 14,469 Okaloosa 347 206 553 10,048 10,850 20,898 Okeechobee 16 44 60 2,108 1,915 4,023 Okeechobee 16 44 60 2,108 1,915 4,023 Okacehobee 16 44 60 2,108 1,915 4,023 Okacehobee 16 44 60 2,108 1,915 4,023 Okacehobee 66 44 60 2,108 1,915 4,023 Okacehobee 67 2,501 3,188 12,660 11,448 237,138 Palm Beach 687 2,501 3,188 12,560 11,448 237,138 Palm Beach 687 2,501 3,188 13,660 14,489 Palm Beach 687 2,501 3,188 13,660 11,448 237,138 Palm Beach 687 2,501 3,188 3,674 2,355 3,444 2,3							
Indian River 57 233 290 19,156 11,094 30,250 Jackson 6 14 20 2,565 3,610 6,175 Jefferson 58 103 161 938 1,297 2,235 Lake 134 365 499 27,384 29,923 57,307 Lee 286 299 585 62,887 37,803 100,690 Leon 339 335 674 15,881 22,606 38,487 Levy 18 42 60 2,579 1,598 4,177 Libery 40 50 90 308 600 908 Macison 25 25 50 953 1,518 2,471 Manicon 714 729 1,443 21,442 23,469 44,911 Maritin 171 196 367 18,793 11,806 30,599 Monroe 92 74 166 5,150	•			1,539			•
Jackson 6 14 20 2,565 3,610 6,175 Jefferson 58 103 161 938 1,297 2,235 Lafeyette 24 132 156 522 572 1,094 Lake 134 365 499 27,384 29,923 57,307 Lee 286 299 585 62,887 37,803 100,690 Leon 339 335 674 15,881 22,606 38,487 Levy 18 42 60 2,579 1,598 4,177 Liberty 40 50 90 308 600 908 Marion 714 729 1,443 21,442 23,469 44,911 Marion 714 729 1,443 21,442 23,469 44,911 Marion 714 729 1,443 21,442 23,469 44,91 Marion 714 729 1,443 21,442 <td></td> <td></td> <td>-</td> <td>7</td> <td></td> <td></td> <td></td>			-	7			
Jefferson 58 103 161 938 1.297 2.235 Lafayette 24 132 156 522 572 1,094 Lake 134 365 499 27.384 29.923 57,307 Lee 286 299 585 62.887 37.803 100,690 Leon 339 335 674 15,881 22,606 38,487 Ley 18 42 60 2,579 1,598 4,177 Liberty 40 50 90 308 600 908 Madison 25 25 50 953 1,518 2,471 Marion 714 729 1,443 21,422 23,469 49,411 Marion 714 729 1,443 21,422 23,469 49,411 Marion 71 196 367 18,793 11,806 30,599 Morrion 92 74 166 5150						· · · · · · · · · · · · · · · · · · ·	
Lafayette							-
Lake 134 365 499 27,884 29,923 57,307 Lee 286 299 585 62,887 37,803 100,690 Leon 339 335 674 15,881 22,606 38,487 Levy 18 42 60 2,579 1,598 4,177 Liberty 40 50 90 308 600 908 Mactison 25 25 50 953 1,518 2,471 Manatee 181 192 373 23,240 20,165 43,405 Marion 714 729 1,443 21,442 23,469 44,911 Marin 171 196 367 18,793 11,806 30,599 Monroe 92 74 166 5,150 5,227 10,377 Nassau 19 312 331 6,863 7,606 14,489 Okalosa 347 206 553 10,048							
Lee 286 299 585 62.887 37.803 100,690 Leon 339 335 674 15.881 22,606 38,487 Levy 18 42 60 2.579 1,598 4,177 Liberty 40 50 90 308 600 908 Macison 25 25 50 953 1,518 2,471 Maniste 181 192 373 23,240 20,165 43,405 Marion 714 729 1,443 21,442 23,469 44,911 Marion 74 166 367 <t< td=""><td>-</td><td></td><td></td><td></td><td></td><td></td><td>-</td></t<>	-						-
Levy 18 42 60 2,579 1,598 4,177 Liberty 40 50 90 308 600 908 Madison 25 25 50 953 1,518 2,471 Manicon 714 192 373 23,240 20,165 43,405 Marion 714 729 1,443 21,442 23,469 44,911 Martin 171 196 367 18,793 11,806 30,599 Morroe 92 74 166 5,150 5,227 10,377 Nassau 19 312 331 6,863 7,606 14,469 Okaloosa 347 206 553 10,048 10,850 20,898 Okechobee 16 44 60 2,108 1,915 4,023 Orange 1,107 681 1,788 46,090 63,638 109,728 Okechobee 16 44 60 2,10	Lee	286	299	585	62,887	37,803	
Liberty 40 50 90 308 600 908 Madison 25 25 50 953 1,518 2,471 Manatee 181 192 373 23,240 20,165 43,405 Marion 714 729 1,443 21,442 23,469 44,911 Martin 171 196 367 18,793 11,806 30,599 Monroe 92 74 166 5,150 5,227 10,377 Nassau 19 312 331 6,863 7,606 14,469 Okaloosa 347 206 553 10,048 10,850 20,898 Okaloosa 11 46 60	Leon		335	674		22,606	38,487
Madison 25 25 50 953 1,518 2,471 Manatee 181 192 373 23,240 20,165 43,405 Marion 714 729 1,443 21,442 23,469 44,911 Marin 171 196 367 18,793 11,806 30,599 Monroe 92 74 166 5,150 5,227 10,377 Massau 19 312 331 6,863 7,606 14,469 Okaloosa 347 206 553 10,048 10,850 20,898 Okechobee 16 44 60 2,108 1,915 4,023 Orange 1,107 681 1,788 46,090 63,638 109,728 Osceola 593 172 765 12,641 14,901 27,542 Out-Of-State 446 415 861 46,081 24,907 70,988 Palm Beach 687 2,501							-
Manatee 181 192 373 23,240 20,165 43,405 Martin 714 729 1,443 21,442 23,469 44,911 Martin 171 196 367 18,793 11,806 30,599 Monroe 92 74 166 5,150 5,227 10,377 Nassau 19 312 331 6,863 7,606 14,469 Okaloosa 347 206 553 10,048 10,850 20,898 Okechobee 16 44 60 2,108 1,915 4,023 Orange 1,107 681 1,788 46,090 63,638 109,728 Osceola 593 172 765 12,641 14,901 27,542 Out-Of-State 446 415 861 46,081 24,907 70,988 Palm Beach 687 2,501 3,188 125,690 111,448 237,138 Pasco 922 366	•						
Martin 714 729 1,443 21,442 23,469 44,911 Martin 171 196 367 18,793 11,806 30,599 Monroe 92 74 166 5,150 5,227 10,377 Nassau 19 312 331 6,863 7,606 14,469 Okaloosa 347 206 553 10,048 10,850 20,898 Okeechobe 16 44 60 2,108 1,915 4,023 Orange 1,107 681 1,788 46,090 63,638 109,728 Oscola 593 172 765 12,641 14,901 27,542 Semble Secola 593 172							
Martin 171 196 367 18,793 11,806 30,599 Monroe 92 74 166 5,150 5,227 10,377 Nassau 19 312 331 6,863 7,606 14,469 Okaloosa 347 206 553 10,048 10,850 20,898 Okechobee 16 44 60 2,108 1,915 4,023 Orange 1,107 681 1,788 46,090 63,638 109,728 Osceola 593 172 765 12,641 14,901 27,542 Out-Of-State 446 415 861 46,081 24,907 70,988 Palm Beach 687 2,501 3,188 125,690 111,448 237,138 Pasco 922 366 1,288 33,674 21,737 55,411 Pinellas 2,473 1,939 4,412 58,361 59,252 117,613 Polk 241 <					·	· ·	-
Monroe 92 74 166 5,150 5,227 10,377 Nassau 19 312 331 6,863 7,606 14,469 Okaloosa 347 206 553 10,048 10,850 20,898 Okeechobee 16 44 60 2,108 1,915 4,023 Orange 1,107 681 1,788 46,090 63,638 109,728 Osceola 593 172 765 12,641 14,901 27,542 Out-Of-State 446 415 861 46,081 24,907 70,988 Palm Beach 687 2,501 3,188 125,690 111,448 237,138 Pasco 922 366 1,288 33,674 21,737 55,411 Pinellas 2,473 1,939 4,412 58,361 59,252 117,613 Polk 241 784 1,025 36,241 22,380 58,621 Putnam 28							
Nassau 19 312 331 6,863 7,606 14,469 Okaloosa 347 206 553 10,048 10,850 20,898 Okeechobee 16 44 60 2,108 1,915 4,023 Orange 1,107 681 1,788 46,090 63,638 109,728 Osceola 593 172 765 12,641 14,901 27,542 Out-Of-State 446 415 861 46,081 24,907 70,988 Palm Beach 687 2,501 3,188 125,690 111,448 237,138 Pasco 922 366 1,288 33,674 21,737 55,411 Plasco 922 366 1,288 33,674 21,737 55,411 Pillas 2,473 1,939 4,412 58,361 59,252 117,613 Polk 241 784 1,025 36,241 22,380 58,621 Putam 28							
Okaloosa 347 206 553 10,048 10,850 20,898 Okeechobee 16 44 60 2,108 1,915 4,023 Orange 1,107 681 1,788 46,090 63,638 109,7728 Osceola 593 172 765 12,641 14,901 27,542 Out-Of-State 446 415 861 46,081 24,907 70,988 Palm Beach 687 2,501 3,188 125,690 111,448 237,138 Pasco 922 366 1,288 33,674 21,737 55,411 Pinellas 2,473 1,939 4,412 58,361 59,252 117,613 Polik 241 784 1,025 36,241 22,380 58,621 Putnam 28 59 87 3,852 2,695 6,547 Santa Rosa 497 55 552 12,900 10,131 23,031 Sarasota 1,460 </td <td></td> <td></td> <td></td> <td></td> <td></td> <td></td> <td></td>							
Okeechobee 16 44 60 2,108 1,915 4,023 Orange 1,107 681 1,788 46,090 63,638 109,728 Osceola 593 172 765 12,641 14,901 27,542 Out-Of-State 446 415 861 46,081 24,907 70,988 Palm Beach 687 2,501 3,188 125,690 111,448 237,138 Pasco 922 366 1,288 33,674 21,737 55,411 Pinellas 2,473 1,939 4,412 58,361 59,252 117,613 Polk 241 784 1,025 36,241 22,380 58,621 Putnam 28 59 87 3,852 2,695 6,547 Sarasota 497 55 552 12,900 10,131 23,031 Saresota 1,460 454 1,914 39,593 29,664 69,257 Seminole 461 <td></td> <td></td> <td></td> <td></td> <td>·</td> <td>· · · · · · · · · · · · · · · · · · ·</td> <td>-</td>					·	· · · · · · · · · · · · · · · · · · ·	-
Osceola 593 172 765 12,641 14,901 27,542 Out-Of-State 446 415 861 46,081 24,907 70,988 Palm Beach 687 2,501 3,188 125,690 111,448 237,138 Pasco 922 366 1,288 33,674 21,737 55,411 Pinellas 2,473 1,939 4,412 58,361 59,252 117,613 Polk 241 784 1,025 36,241 22,380 58,621 Putnam 28 59 87 3,852 2,695 6,547 Santa Rosa 497 55 552 12,900 10,131 23,031 Sarasota 1,460 454 1,914 39,593 29,664 69,257 Seminole 461 435 896 17,013 31,222 48,235 St. Johns 108 626 734 25,532 23,940 49,472 St. Lucie 28	Okeechobee	16	44		2,108	1,915	
Out-Of-State 446 415 861 46,081 24,907 70,988 Palm Beach 687 2,501 3,188 125,690 111,448 237,138 Pasco 922 366 1,288 33,674 21,737 55,411 Pinellas 2,473 1,939 4,412 58,361 59,252 117,613 Polk 241 784 1,025 36,241 22,380 58,621 Putnam 28 59 87 3,852 2,695 6,547 Sarta Rosa 497 55 552 12,900 10,131 23,031 Sarasota 1,460 454 1,914 39,593 29,664 69,257 Seminole 461 435 896 17,013 31,222 48,235 St. Johns 108 626 734 25,532 23,940 49,472 St. Lucie 285 158 443 20,159 18,488 38,647 Suwarrer 3	Orange	1,107	681	1,788	46,090	63,638	109,728
Palm Beach 687 2,501 3,188 125,690 111,448 237,138 Pasco 922 366 1,288 33,674 21,737 55,411 Pinellas 2,473 1,939 4,412 58,361 59,252 117,613 Polk 241 784 1,025 36,241 22,380 58,621 Putnam 28 59 87 3,852 2,695 6,547 Santa Rosa 497 55 552 12,900 10,131 23,031 Sarasota 1,460 454 1,914 39,593 29,664 69,257 Seminole 461 435 896 17,013 31,222 48,235 St. Johns 108 626 734 25,532 23,940 49,472 St. Lucie 285 158 443 20,159 18,488 38,647 Suwarner 383 154 537 24,379 8,338 32,717 Suwarnee 41 <td></td> <td></td> <td></td> <td></td> <td>· ·</td> <td>· · · · · · · · · · · · · · · · · · ·</td> <td></td>					· ·	· · · · · · · · · · · · · · · · · · ·	
Pasco 922 366 1,288 33,674 21,737 55,411 Pinellas 2,473 1,939 4,412 58,361 59,252 117,613 Polk 241 784 1,025 36,241 22,380 58,621 Putnam 28 59 87 3,852 2,695 6,547 Santa Rosa 497 55 552 12,900 10,131 23,031 Sarasota 1,460 454 1,914 39,593 29,664 69,257 Seminole 461 435 896 17,013 31,222 48,235 St. Johns 108 626 734 25,532 23,940 49,472 St. Lucie 285 158 443 20,159 18,488 38,647 Suwarnee 31 154 537 24,379 8,338 32,717 Suwarnee 41 228 269 2,415 2,434 4,849 Taylor 1 10<							
Pinellas 2,473 1,939 4,412 58,361 59,252 117,613 Polk 241 784 1,025 36,241 22,380 58,621 Putnam 28 59 87 3,852 2,695 6,547 Santa Rosa 497 55 552 12,900 10,131 23,031 Sarasota 1,460 454 1,914 39,593 29,664 69,257 Seminole 461 435 896 17,013 31,222 48,235 St. Johns 108 626 734 25,532 23,940 49,472 St. Lucie 285 158 443 20,159 18,488 38,647 Sumter 383 154 537 24,379 8,338 32,717 Suwannee 41 228 269 2,415 2,434 4,849 Taylor 1 10 11 1,568 1,075 2,643 Union 7 2							-
Polk 241 784 1,025 36,241 22,380 58,621 Putnam 28 59 87 3,852 2,695 6,547 Santa Rosa 497 55 552 12,900 10,131 23,031 Sarasota 1,460 454 1,914 39,593 29,664 69,257 Seminole 461 435 896 17,013 31,222 48,235 St. Johns 108 626 734 25,532 23,940 49,472 St. Lucie 285 158 443 20,159 18,488 38,647 Suwarner 383 154 537 24,379 8,338 32,717 Suwannee 41 228 269 2,415 2,434 4,849 Taylor 1 10 11 1,568 1,075 2,643 Union 7 2 9 513 664 1,177 Volusia 250 97 347							
Putnam 28 59 87 3,852 2,695 6,547 Santa Rosa 497 55 552 12,900 10,131 23,031 Sarasota 1,460 454 1,914 39,593 29,664 69,257 Seminole 461 435 896 17,013 31,222 48,235 St. Johns 108 626 734 25,532 23,940 49,472 St. Lucie 285 158 443 20,159 18,488 38,647 Sumter 383 154 537 24,379 8,338 32,717 Suwannee 41 228 269 2,415 2,434 4,849 Taylor 1 10 11 1,568 1,075 2,643 Union 7 2 9 513 664 1,177 Volusia 250 97 347 39,905 27,743 67,648 Wakulla 21 19 40					·	· · · · · · · · · · · · · · · · · · ·	
Santa Rosa 497 55 552 12,900 10,131 23,031 Sarasota 1,460 454 1,914 39,593 29,664 69,257 Seminole 461 435 896 17,013 31,222 48,235 St. Johns 108 626 734 25,532 23,940 49,472 St. Lucie 285 158 443 20,159 18,488 38,647 Sumter 383 154 537 24,379 8,338 32,717 Suwannee 41 228 269 2,415 2,434 4,849 Taylor 1 10 11 1,568 1,075 2,643 Union 7 2 9 513 664 1,177 Unknown 201 15 216 1,941 916 2,857 Volusia 250 97 347 39,905 27,743 67,648 Wakulla 21 4 4						·	
Sarasota 1,460 454 1,914 39,593 29,664 69,257 Seminole 461 435 896 17,013 31,222 48,235 St. Johns 108 626 734 25,532 23,940 49,472 St. Lucie 285 158 443 20,159 18,488 38,647 Sumter 383 154 537 24,379 8,338 32,717 Suwannee 41 228 269 2,415 2,434 4,849 Taylor 1 10 11 1,568 1,075 2,643 Union 7 2 9 513 664 1,177 Unknown 201 15 216 1,941 916 2,857 Volusia 250 97 347 39,905 27,743 67,648 Wakulla 21 19 40 2,329 2,040 4,369 Walton 226 89 315 <td< td=""><td></td><td></td><td></td><td></td><td>·</td><td>· · · · · · · · · · · · · · · · · · ·</td><td></td></td<>					·	· · · · · · · · · · · · · · · · · · ·	
Seminole 461 435 896 17,013 31,222 48,235 St. Johns 108 626 734 25,532 23,940 49,472 St. Lucie 285 158 443 20,159 18,488 38,647 Sumter 383 154 537 24,379 8,338 32,717 Suwannee 41 228 269 2,415 2,434 4,849 Taylor 1 10 11 1,568 1,075 2,643 Union 7 2 9 513 664 1,177 Unknown 201 15 216 1,941 916 2,857 Volusia 250 97 347 39,905 27,743 67,648 Wakulla 21 19 40 2,329 2,040 4,369 Walton 226 89 315 5,702 4,005 9,707 Washington 1 4 5 1,134 1,157 2,291							
St. Lucie 285 158 443 20,159 18,488 38,647 Sumter 383 154 537 24,379 8,338 32,717 Suwannee 41 228 269 2,415 2,434 4,849 Taylor 1 10 11 1,568 1,075 2,643 Union 7 2 9 513 664 1,177 Unknown 201 15 216 1,941 916 2,857 Volusia 250 97 347 39,905 27,743 67,648 Wakulla 21 19 40 2,329 2,040 4,369 Walton 226 89 315 5,702 4,005 9,707 Washington 1 4 5 1,134 1,157 2,291			435		· ·	· ·	
Sumter 383 154 537 24,379 8,338 32,717 Suwannee 41 228 269 2,415 2,434 4,849 Taylor 1 10 11 1,568 1,075 2,643 Union 7 2 9 513 664 1,177 Unknown 201 15 216 1,941 916 2,857 Volusia 250 97 347 39,905 27,743 67,648 Wakulla 21 19 40 2,329 2,040 4,369 Walton 226 89 315 5,702 4,005 9,707 Washington 1 4 5 1,134 1,157 2,291		108		734			
Suwannee 41 228 269 2,415 2,434 4,849 Taylor 1 10 11 1,568 1,075 2,643 Union 7 2 9 513 664 1,177 Unknown 201 15 216 1,941 916 2,857 Volusia 250 97 347 39,905 27,743 67,648 Wakulla 21 19 40 2,329 2,040 4,369 Walton 226 89 315 5,702 4,005 9,707 Washington 1 4 5 1,134 1,157 2,291							
Taylor 1 10 11 1,568 1,075 2,643 Union 7 2 9 513 664 1,177 Unknown 201 15 216 1,941 916 2,857 Volusia 250 97 347 39,905 27,743 67,648 Wakulla 21 19 40 2,329 2,040 4,369 Walton 226 89 315 5,702 4,005 9,707 Washington 1 4 5 1,134 1,157 2,291					· ·		·
Union 7 2 9 513 664 1,177 Unknown 201 15 216 1,941 916 2,857 Volusia 250 97 347 39,905 27,743 67,648 Wakulla 21 19 40 2,329 2,040 4,369 Walton 226 89 315 5,702 4,005 9,707 Washington 1 4 5 1,134 1,157 2,291							
Unknown 201 15 216 1,941 916 2,857 Volusia 250 97 347 39,905 27,743 67,648 Wakulla 21 19 40 2,329 2,040 4,369 Walton 226 89 315 5,702 4,005 9,707 Washington 1 4 5 1,134 1,157 2,291							
Volusia 250 97 347 39,905 27,743 67,648 Wakulla 21 19 40 2,329 2,040 4,369 Walton 226 89 315 5,702 4,005 9,707 Washington 1 4 5 1,134 1,157 2,291							
Wakulla 21 19 40 2,329 2,040 4,369 Walton 226 89 315 5,702 4,005 9,707 Washington 1 4 5 1,134 1,157 2,291							-
Walton 226 89 315 5,702 4,005 9,707 Washington 1 4 5 1,134 1,157 2,291							-
Washington 1 4 5 1,134 1,157 2,291					·		-
							-