COVID-19: vaccine summary

Vaccination data through Jan 23, 2021 as of Jan 24, 2021 at 12:05 AM

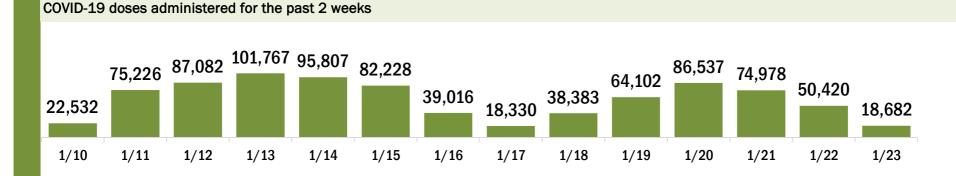
Data in this report are provisional and subject to change.

Data in this summary pertain to COVID-19 vaccines approved by the U.S. Food and Drug Administration and have been issued an Emergency Use Authorization. These data summarize the number of people who have received either their first dose or have completed the series for a COVID-19 vaccine. A person can only be counted in one category, first dose or series complete.

COVID-19 doses administered in Florida					
Doses administered	1,534,816				
Total number of doses of the COVID-19 vaccine that ha	ve been administered in				

Total people vaccinated	1,379,502
First dose	1,224,188
Series completed	155,314

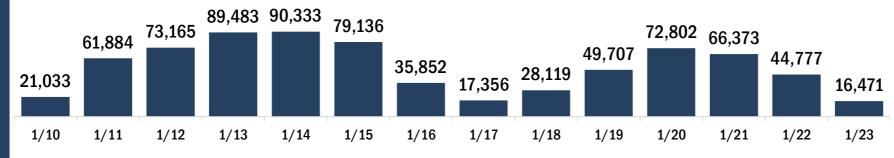
Demographic summary	First dose	Series complete	Total people vaccinated			
Age group	1,224,188	155,314	1,379,502			
16-24 years	17,161	4,094	21,255			
25-34 years	52,250	24,210	76,460			
35-44 years	64,733	28,386	93,119			
45-54 years	79,097	30,190	109,287 135,596			
55-64 years	104,157	31,439				
65-74 years	502,451	17,870	520,321			
75-84 years	289,212	10,022	299,234			
85+ years	115,127	9,103	124,230			
Race	1,224,188	155,314	1,379,502			
American Indian/Alaskan	4,430	423	4,853			
Black	58,586	9,335	67,921			
Other	174,033	43,142	217,175			
Unknown	198,543	18,880	217,423			
White	788,596	83,534	872,130			
Other race includes Asian, native Hawaiian/Pacific Islander, or other.						
Ethnicity	1,224,188	155,314	1,379,502			
Hispanic	101,772	14,554	116,326			
Non-Hispanic	571,768	70,048	641,816			
Unknown	550,648	70,712	621,360			
Gender	1,224,188	155,314	1,379,502			
Female	707,596	94,620	802,216			
Male	509,906	60,230	570,136			
Unknown	6,686	464	7,150			



Date dose administered (12:00 am to 11:59 pm)

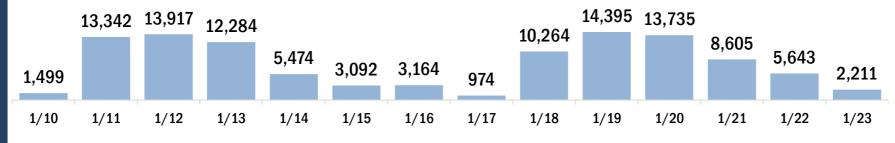
Persons vaccinated for COVID-19 for the past 2 weeks

Number of persons who received their first dose of the COVID-19 vaccine



Date dose administered (12:00 am to 11:59 pm)

Number of persons who received their second dose and completed the COVID-19 vaccine series



Date dose administered (12:00 am to 11:59 pm)

COVID-19: vaccine summary

Vaccination data through Jan 23, 2021 as of Jan 24, 2021 at 12:05 AM

Data in this report are provisional and subject to change.

This table is the number of people who received their first dose or completed their COVID-19 vaccine series yesterday and cumulatively by county of residence.

Alberton Complete	This table is the namber of pec	Yesterday (Jan 23)		Cumulative			
Baker 1 4 5 1,241 77 1,318 By 40 1 41 10,448 276 10,726 Brufford 0 3 3 3 1,213 129 1,348 276 10,726 Brufford 0 3 3 3 1,213 129 1,348 276 10,726 Brufford 422 31 4,833 30,303 30,202 33,393 260 ward 1,638 165 1,500 10,11,101 17,347 124,7139	County of residence		Series		First dose		
Bey	Alachua	276	233	509	·	· ·	26,958
Presented 0 3 3 1.213 1.28 1.345	Baker						-
Breward	-				·		-
Stroward 1,635 165 1,800 107,72 17,547 124,719 126,1010							
Calboun 0 0 0 1.197 94 1.291 Chrust 599 8 607 10.386 606 10.992 Clay 30 42 72 9.837 1.687 11.524 Colletr 62 0 62 23.345 23.25 25.571 Colletr 72 0 62 23.345 23.25 25.571 Colletr 8 0 0 62 23.345 23.25 25.571 Colletr 9 0 0 2 23.345 23.25 25.571 Colletr 9 0 0 0 2 23.45 23.25 25.571 Colletr 9 0 0 0 0 0 0 0 0 0 0 0 0 0 0 0 0 0 0						· ·	
Charlotte							
Circus							
Caly	Citrus						
Columbia 2 3 5 3.688 1.69 3.867 Dazier 2.230 151 2.381 129.976 23.514 153.490 Dazier 0 0 2 2 2.441 39 2.180 Dixier 0 0 0 699 26 72.5 Duval 726 383 1.109 61.584 9.763 71.367 Escambia 4 22 26 20.687 1.639 22.326 Fiegler 46 12 58 6.635 697 7.532 Freikin 4 0 4 1.098 1.1 1.226 Garisder 0 1 1 1.095 1.524 Garisder 0 1 1 1.095 1.524 Guldes 0 0 0 0 0 0 0 Guldes 0 0 0 0 0 0 0 Hamitton 1 0 1 1.007 27 1.224 Herndry 0 0 0 0 1.682 22 1.704 Hernando 70 1 71 10.799 841 1.140 Helborough 523 51 574 49.188 11.422 60.610 Holmes 0 0 0 0 1.112 149 Ladrough 73 3 76 12.435 704 13.139 Ladrough 73 1 1 1 1 1 1 1 Ladrough 73 3 76 12.435 704 13.139 Ladrough 73 1 1 1 1 1 1 1 1 Ladrough 73 1 1 1 1 1 1 1 1 Ladrough 74 77 78 1 1 1 1 1 Ladrough 75 1 1 1 1 1 1 1 1 1	Clay	30	42			1,687	
Deale	Collier	62	0	62	23,345	2,326	25,671
Desoto 0	Columbia						
Disign 0							
Divariance 1766 383 1.109 61.584 9.783 71.387							
Seambib 4							
Flager							-
Franklin							
Gardselm 31 3 34 3.514 52 3.566 Gardselm 31 3 34 3.514 52 3.566 Gardselm 3 1 1 995 129 1.124 Glades 0 0 0 0 511 1 512							
Gilchrist 0 1 1 995 129 1,124 Golfed	Gadsden						-
Gulf Hamilton 1 0 1 1,015 8 1,029 Hardee 1 0 0 1 1,015 8 1,023 Hardee 1 1 0 0 1 1,015 8 1,023 Hardee 1 1 0 0 1 1,015 8 1,023 Hardee 1 1 0 0 1 1,015 8 1,023 Hardee 1 1 0 0 1 1,015 8 1,023 Hardee 1 1 0 0 1 1,015 8 1,023 Hardee 1 1 0 0 0 1 1,027 27 1,234 Hendey 0 0 0 0 0 1,682 22 1,704 Hemando 70 1 1 71 10,799 841 11,640 Highlands 395 22 361 574 49,188 11,427 407 4,724 Highlands 395 23 61 574 49,188 11,422 60,610 10 10 1,112 149 1,281 10,018 10,018 10,018 10,018 11,019	Gilchrist					129	
Hamilton 1 0 1 1,015 8 1,023 Hendry 0 0 1 1,005 8 1,023 Hendry 0 0 0 0 1,682 22 1,704 Highlands 395 2 395 1 574 49,188 11,422 60,6810 Highlands 523 51 574 49,188 11,422 60,6810 Holmes 0 0 0 0 1,112 149 1,261 Holmes 0 0 0 0 1,112 149 1,261 Holmes 0 0 1 1 4,287 180 4,467 180 1,468 1,469 1,468 1,469 1,468 1,469 1,468 1,469 1,468 1,469 1,468 1,469 1,468 1,469 1,468 1,469 1,	Glades	0	0	0	511	1	512
Hardee	Gulf						
Hendry							-
Hernando							
Highlands 395 2 397 4,317 407 4,724 4,118 11,422 60,610 Molmes 0 0 0 0 1,112 149 1,261 1,001 1,0							
Hilsborough 523 51 574 49,188 11,422 60,610 Holimes					·		-
Holmes 0 0 0 1.112 149 1.261 1.2							
Indian River 73 3 76 12,435 704 13,139 Jackson 1 0 1 4,287 180 4,467 1816 Jackson 1 1 0 1 1 4,287 180 4,467 1816 Jackson 1 1 0 0 1 1 4,287 180 4,467 1816 Jackson 1 1 0 0 1 1 4,287 180 4,467 1816 Jackson 4 4 8 1,407 30 1,437 Jackson 4 4 8 1,407 30 1,437 Jackson 6 6 18 624 29,916 2,106 32,022 Lee 115 21 136 39,745 4,796 44,541 Leon 1,187 92 1,279 23,963 1,246 25,209 Jackson 1 1,887 92 1,279 23,963 1,246 25,209 Jackson 1 1 1 2 1,822 12 1,834 Marite 9 1 1 6 1,800 147 1,947 Jackson 1 1 1 2 1,822 12 12 1,834 Marite 135 118 253 19,104 2,153 21,257 Marion 57 7 64 21,682 1,951 23,643 Martin 833 73 906 12,710 1,076 13,786 Monroe 10 0 10 5,288 323 5,611 Nassau 163 68 231 6,927 569 7,496 Okaloosa 730 4 734 11,928 522 12,450 Okacechobee 4 1 5 2,016 269 2,285 Orange 900 93 993 60,238 12,510 72,748 Okacechobee 4 1 382 45,591 1,943 14,838 Jackson 669 56 725 11,742 7,313 125,055 Pasco 447 5 452 20,979 3,203 24,182 Jackson 12 26 138 13,169 719 13,888 Jackson 12 26 138 13,169 719 13,888 Jackson 12 26 138 13,169 719 13,888 Jackson 143 95 32 26 26 24 26,985 3,841 30,826 St. Johns 143 95 23 24,686 3,190 25,876 St. Johns 143 95 23 24,686 3,190 25,876 St. Johns 143 95 23 2,482 53 3,481 30,826 St. Johns 143 95 23 2,482 53 3,481 30,826 St. Johns 143 95 23 2,482 53 3,578 Jackson 141 16 457 29,246 4,094 33,340 Wakulla 18 5 23 2,482 53 2,535 Walton 58 0 58 4,978 55 5,033 Washington 0 0 0 0 1,531 71 1,602 Washington 1 1 1 1 1 1 1 1 1 1 1 1 1 1 1 1 1 1 1						· ·	-
Jackson							
Lafayette 0 2 2 2 567 35 602 Lake 606 18 624 29,916 2,106 32,022 Lee 11.5 21 136 39,745 4,796 44,541 Leon 1,187 92 1,279 23,963 1,246 25,209 Lew 5 1 6 1,800 147 1,947 Liberty 0 0 0 649 13 662 Madison 1 1 2 1,822 12 1,834 Marion 57 7 64 21,692 1,951 23,643 Marion 57 7 64 21,692 1,951 23,643 Marion 57 7 64 21,592 1,951 23,643 Marion 5 70 64 21,692 1,951 23,643 Marion 10 0 10 5,288 323	Jackson				·		
Lake 666 18 624 29.916 2.106 32.022 Lee 115 21 136 39.745 4.796 44,541 Leon 1,187 92 1,279 23,963 1,246 25,209 Levy 5 1 1 6 1.800 147 1,947 Liberty 0 0 0 0 649 13 662 Madison 1 1 1 2 1,2 1,822 12 12 1,834 Martin 1 1 2 1,652 1,951 1,951 23,643 Martin 1 1 0 0 10 5,288 323 5,611 Narsau 163 68 231 6,927 569 7,496 Nakosou 1 1 0 0 10 5,288 323 5,611 Nassau 163 68 231 6,927 569 7,496 Nakosou 1 63 68 231 6,927 569 7,496 Nakosou 1 5 20,000 93 993 60,238 12,510 72,748 Narge 9 900 93 93 93 60,238 12,510 72,748 Narge 9 900 93 93 93 60,238 12,510 72,748 Narge 9 900 93 93 93 60,238 12,510 72,748 Narge 9 900 93 93 93 60,238 12,510 72,748 Narge 9 900 93 93 93 60,238 12,510 72,748 Narge 9 900 93 93 93 60,238 12,510 72,748 Narge 9 900 93 93 93 60,238 12,510 72,748 Narge 9 900 93 93 93 60,238 12,510 72,748 Narge 9 900 93 93 93 60,238 12,510 72,748 Narge 9 900 93 93 93 60,238 12,510 72,748 Narge 9 900 93 93 93 60,238 12,510 73,748 Narge 9 900 93 93 93 60,238 12,510 73,748 Narge 9 900 93 93 93 60,238 12,510 73,748 Narge 9 900 93 93 93 60,238 12,510 73,748 Narge 9 900 93 93 93 93 60,238 12,510 73,748 Narge 9 900 93 93 93 93 93 93 93 93 93 93 93 93 93	Jefferson	4	4	8	1,407	30	1,437
Lee 115 21 136 39,745 4,796 44,541 Leon 1,187 92 1,279 23,963 1,246 25,209 Levy 5 1 6 1,800 147 1,947 Liberty 0 0 0 0 0 649 13 662 Madlson 1 1 1 2 1,824 12 12,834 Manatee 135 118 253 19,104 2,153 21,257 Marion 57 7 64 21,692 1,951 23,643 Mariin 833 73 906 12,710 1,076 13,786 Monroe 10 0 0 10 5,288 323 5,611 Massau 163 68 231 6,927 569 7,496 Okaloosa 730 4 734 11,928 522 12,450 Okeechobee 4 1 5 5 2,016 269 2,285 Okeechobee 4 1 5 5 2,016 269 2,285 Okeechobe 393 993 60,238 12,510 72,748 Okceola 529 10 539 13,389 1,449 14,838 Okceola 529 10 539 13,389 1,449 14,838 Okceola 669 56 725 117,742 7,313 125,055 Pasco 447 5 45 20,979 3,203 24,182 Phiellas 257 65 322 51,043 9,530 60,573 Polk 240 10 250 24,099 2,560 26,659 Phiellas 257 65 322 51,043 9,530 60,573 Polk 240 10 250 24,099 2,560 26,659 Phiellas 525 12 6 138 13,169 719 13,888 Sarasota 90 38 128 27,726 3,757 31,483 Sarasota 90 38 128 2,586 3,190 25,876 Sk. Lucie 416 51 467 17,331 1,297 18,628 Sk. Lucie 416 51 467 17,331 1,29	Lafayette						
Leon 1,187 92 1,279 23,963 1,246 25,209 Levy 5 1 6 1,800 147 1,947 Liberty 0 0 0 649 13 662 Madison 1 1 1 2 1,822 12 1,834 Marin 35 118 253 19,104 2,153 21,257 Marin 833 73 906 12,710 1,076 13,786 Morrior 10 0 10 5,288 323 5,611 Nassau 163 68 231 6,927 569 7,496 Okacosa 730 4 734 11,928 522 12,450 Okeechobe 4 1 5 2,016 269 2,285 Orange 900 93 993 60,238 12,510 72,748 Soccola 529 10 539 13,389 1,449 </td <td>Lake</td> <td></td> <td></td> <td></td> <td></td> <td></td> <td>-</td>	Lake						-
Levy 5 1 6 1 6 1.800 147 1.947 1.947 1.1berty 0 0 0 0 649 13 662 Madison 1 1 1 2 1.822 12 1.834 Manatee 135 118 253 19.104 2.153 21.257 Marion 57 7 64 21.692 1.951 23.643 Marion 10 0 10 5.288 323 5.611 Massau 163 68 231 6.927 569 7.496 Massau 17.510 72.748 9.00 9.3 993 993 60.238 12.510 72.748 9.00 9.00 93 993 993 60.238 12.510 72.748 9.00 9.00 93 993 993 10.238 1.2510 72.748 9.00 9.00 93 993 13.389 1.449 14.838 0.00 1.00 539 13.389 1.449 14.838 0.00 1.00 539 13.389 1.449 14.838 0.00 1.00 539 13.389 1.449 14.838 0.00 1.00 539 13.389 1.449 14.838 0.00 1.00 1.00 1.00 1.00 1.00 1.00 1.0	Lee						-
Liberty 0 0 0 649 13 662 Madison 1 1 1 2 1,822 12 1,834 Manatee 135 118 253 19,104 2,153 21,257 Marion 57 7 64 21,692 1,951 23,643 Marin 833 73 906 12,710 1,076 13,786 Monroe 10 0 10 5,288 323 5,611 Nassau 163 68 231 6,927 569 7,496 Okaloosa 730 4 734 11,928 522 12,450 Okaechobee 4 1 5 2,016 269 2,285 Orange 900 93 993 60,238 12,510 72,748 Out-Of-State 341 41 382 45,591 1,843 47,434 Palm Beach 669 56 725 117,742 7,313 125,055 Pasco 447 5 452 20,979 3,203 24,182 Pinellas 257 65 322 51,043 9,530 60,573 Polik 240 10 250 24,099 2,560 26,659 Putnam 5 4 9 3,186 164 3,350 Sarrasota 90 38 128 12,60 27,726 3,757 31,483 Seminole 602 22 624 26,985 3,841 30,826 Sumber 131 4 135 13,263 15,263 Sumannee 0 5 5 5 2,630 79 2,709 Taylor 0 0 0 7,61 32 793 Uniknown 4 3 7 1,019 178 1,197 Volusia 441 16 457 29,246 4,094 33,340 Washington 0 0 0 1,531 71 1,603							
Madisson 1 1 2 1,822 12 1,834 Manatee 135 118 253 19,104 2,153 21,257 Marion 57 7 64 21,692 1,951 23,643 Martin 833 73 906 12,710 1,076 13,786 Monroe 10 0 10 5,288 323 5,611 Morroe 10 0 10 5,288 323 5,611 Massau 163 68 231 6,927 569 7,496 Okaloosa 730 4 734 11,928 522 12,450 Okechobee 4 1 5 2,016 269 7,496 Orceola 529 10 539 13,389 1,449 14,838 Out-Of-State 341 41 382 45,591 1,843 47,434 Palm Beach 669 56 725 117,742 <th< td=""><td></td><td></td><td></td><td></td><td></td><td></td><td></td></th<>							
Manatee 135 118 253 19,104 2,153 21,257 Marion 57 7 64 21,692 1,951 23,643 Marin 833 73 906 12,710 1,076 13,786 Monroe 10 0 10 5,288 323 5,611 Nassau 163 68 231 6,927 569 7,496 Okaloosa 730 4 734 11,928 522 12,450 Okeechobee 4 1 5 2,016 269 2,285 Orange 900 93 993 60,238 12,510 72,748 Osceola 529 10 539 13,389 1,449 14,838 Out-Of-State 341 41 382 45,591 1,843 47,434 Palm Beach 669 56 725 117,742 7,313 125,055 Pasco 447 5 452 20,979 </td <td></td> <td></td> <td></td> <td></td> <td></td> <td></td> <td></td>							
Martin 57 7 64 21,692 1,951 23,643 Martin 833 73 906 12,710 1,076 13,786 Monroe 10 0 10 5,288 323 5,611 Nassau 163 68 231 6,927 569 7,496 Okaloosa 730 4 734 11,928 522 12,450 Okaechobee 4 1 5 2,016 269 2,285 Orange 900 93 993 60,238 12,510 72,748 Osceola 529 10 539 13,389 1,449 14,838 Ost-Of-State 341 41 382 45,591 1,843 47,434 Palm Beach 669 56 725 117,742 7,313 125,055 Pasco 447 5 452 20,979 3,203 24,182 Pincellas 257 65 322 51,043							-
Martin 833 73 906 12,710 1,076 13,786 Monroe 10 0 10 5,288 323 5,611 Massau 163 68 231 6,927 569 7,496 Okadoosa 730 4 734 11,928 522 12,450 Okechobee 4 1 5 2,016 269 2,2285 Orange 900 93 993 60,238 12,510 72,748 Osceola 529 10 539 13,389 1,449 14,833 Out-Of-State 341 41 382 45,591 1,843 47,434 Palm Beach 669 56 725 117,742 7,313 125,055 Pasco 447 5 452 20,979 3,203 24,182 Pinellas 257 65 322 51,043 9,530 60,573 Polk 240 10 250 24,099	Marion						
Monroe 10 0 10 5.288 323 5,611 Nassau 163 68 231 6,927 569 7,496 Okaloosa 730 4 734 11,928 522 12,450 Okeechobee 4 1 5 2,016 269 2,285 Orange 900 93 993 60,238 12,510 72,748 Osceola 529 10 539 13,389 1,449 14,838 Osceola 529 10 539 13,389 1,449 14,838 Out-Of-State 341 41 382 45,591 1,843 47,434 Palm Beach 669 56 725 117,742 7,313 125,055 Pasco 447 5 452 20,979 3,203 24,182 Pinellas 257 65 322 51,043 9,530 60,573 Polk 240 10 250 24,09	Martin						
Okaloosa 730 4 734 11,928 522 12,450 Okeechobee 4 1 5 2,016 269 2,285 Orange 900 93 993 60,238 12,510 72,748 Osceola 529 10 539 13,389 1,449 14,838 Out-Of-State 341 41 382 45,591 1,843 47,434 Palm Beach 669 56 725 117,742 7,313 125,055 Pasco 447 5 452 20,979 3,203 24,182 Pinellas 257 65 322 51,043 9,530 60,573 Polik 240 10 250 24,099 2,560 26,659 Putnam 5 4 9 3,186 164 3,350 Sarta Rosa 112 26 138 13,169 719 13,888 Sarasota 90 38 128	Monroe	10	0	10	5,288	323	
Okeechobee 4 1 5 2,016 269 2,285 Orange 900 93 993 60,238 12,510 72,748 Osceola 529 10 539 13,389 1,449 14,838 Out-Of-State 341 41 382 45,591 1,843 47,434 Palm Beach 669 56 725 117,742 7,313 125,055 Pasco 447 5 452 20,979 3,203 24,182 Pinellas 257 65 322 51,043 9,530 60,573 Polk 240 10 250 24,099 2,560 26,659 Putnam 5 4 9 3,186 164 3,350 Sartasta 112 26 138 13,169 719 13,888 Sarestota 90 38 128 27,726 3,757 31,483 Seminole 602 22 624 <th< td=""><td>Nassau</td><td></td><td>68</td><td></td><td></td><td></td><td></td></th<>	Nassau		68				
Orange 900 93 993 60,238 12,510 72,748 Osceola 529 10 539 13,389 1,449 14,838 Out-Of-State 341 41 382 45,591 1,843 47,434 Palm Beach 669 56 725 117,742 7,313 125,055 Pasco 447 5 452 20,979 3,203 24,182 Pinellas 257 65 322 51,043 9,530 60,573 Polk 240 10 250 24,099 2,560 26,659 Putnam 5 4 9 3,186 164 3,350 Santa Rosa 112 26 138 13,169 719 13,888 Sarasota 90 38 128 27,726 3,757 31,483 Seminole 602 22 624 26,985 3,841 30,826 St. Johns 143 95 238	Okaloosa						
Osceola 529 10 539 13,389 1,449 14,838 Out-Of-State 341 41 382 45,591 1,843 47,434 Palm Beach 669 56 725 117,742 7,313 125,055 Pasco 447 5 452 20,979 3,203 24,182 Pinellas 257 65 322 51,043 9,530 60,573 Polk 240 10 250 24,099 2,560 26,659 Putnam 5 4 9 3,186 164 3,350 Sartasota 112 26 138 13,169 719 13,888 Seminole 602 22 624 26,985 3,841 30,826 St. Johns 143 95 238 2,686 3,190 25,876 St. Lucie 416 51 467 17,331 1,297 18,628 Sumannee 0 5 5	Okeechobee						
Out-Of-State 341 41 382 45,591 1,843 47,434 Palm Beach 669 56 725 117,742 7,313 125,055 Pasco 447 5 452 20,979 3,203 24,182 Pinellas 257 65 322 51,043 9,530 60,573 Polk 240 10 250 24,099 2,560 26,659 Putnam 5 4 9 3,186 164 3,350 Santa Rosa 112 26 138 13,169 719 13,888 Sarasota 90 38 128 27,726 3,757 31,483 Seminole 602 22 624 26,985 3,841 30,826 St. Lucie 416 51 467 17,331 1,297 18,628 Stumer 131 4 135 13,263 315 13,578 Suwannee 0 5 5 <t< td=""><td></td><td></td><td></td><td></td><td></td><td></td><td></td></t<>							
Palm Beach 669 56 725 117,742 7,313 125,055 Pasco 447 5 452 20,979 3,203 24,182 Pinellas 257 65 322 51,043 9,530 60,573 Polk 240 10 250 24,099 2,560 26,659 Putnam 5 4 9 3,186 164 3,350 Santa Rosa 112 26 138 13,169 719 13,888 Sarasota 90 38 128 27,726 3,757 31,483 Seminole 602 22 624 26,985 3,841 30,826 St. Johns 143 95 238 22,686 3,190 25,876 St. Lucie 416 51 467 17,331 1,297 18,628 Sumter 131 4 135 13,263 315 13,578 Suwannee 0 5 5 2							
Pasco 447 5 452 20,979 3,203 24,182 Pinellas 257 65 322 51,043 9,530 60,573 Polk 240 10 250 24,099 2,560 26,659 Putnam 5 4 9 3,186 164 3,350 Santa Rosa 112 26 138 13,169 719 13,888 Sarasota 90 38 128 27,726 3,757 31,483 Seminole 602 22 624 26,985 3,841 30,826 St. Johns 143 95 238 22,686 3,190 25,876 St. Lucie 416 51 467 17,331 1,297 18,628 Sumter 131 4 135 13,263 315 13,578 Suwannee 0 5 5 2,630 79 2,709 Taylor 0 0 0 1,318							
Pinellas 257 65 322 51,043 9,530 60,573 Polk 240 10 250 24,099 2,560 26,659 Putnam 5 4 9 3,186 164 3,350 Santa Rosa 112 26 138 13,169 719 13,888 Sarasota 90 38 128 27,726 3,757 31,483 Seminole 602 22 624 26,985 3,841 30,826 St. Johns 143 95 238 22,686 3,190 25,876 St. Lucie 416 51 467 17,331 1,297 18,628 Sumter 131 4 135 13,263 315 13,578 Suwannee 0 5 5 2,630 79 2,709 Taylor 0 0 0 1,318 59 1,377 Uniknown 4 3 7 1,019							-
Polk 240 10 250 24,099 2,560 26,659 Putnam 5 4 9 3,186 164 3,350 Santa Rosa 112 26 138 13,169 719 13,888 Sarasota 90 38 128 27,726 3,757 31,483 Seminole 602 22 624 26,985 3,841 30,826 St. Johns 143 95 238 22,686 3,190 25,876 St. Lucie 416 51 467 17,331 1,297 18,628 St. Lucie 416 51 467 17,331 1,297 18,628 Sumter 131 4 135 13,263 315 13,578 Suwannee 0 5 5 2,630 79 2,709 Taylor 0 0 0 761 32 793 Unknown 4 3 7 1,019 178<							
Putnam 5 4 9 3,186 164 3,350 Santa Rosa 112 26 138 13,169 719 13,888 Sarasota 90 38 128 27,726 3,757 31,483 Seminole 602 22 624 26,985 3,841 30,826 St. Johns 143 95 238 22,686 3,190 25,876 St. Lucie 416 51 467 17,331 1,297 18,628 Suwter 131 4 135 13,263 315 13,578 Suwannee 0 5 5 2,630 79 2,709 Taylor 0 0 0 1,318 59 1,377 Union 0 0 0 761 32 793 Unknown 4 3 7 1,019 178 1,197 Volusia 441 16 457 29,246 4,094	Polk						
Santa Rosa 112 26 138 13,169 719 13,888 Sarasota 90 38 128 27,726 3,757 31,483 Seminole 602 22 624 26,985 3,841 30,826 St. Johns 143 95 238 22,686 3,190 25,876 St. Lucie 416 51 467 17,331 1,297 18,628 Sumter 131 4 135 13,263 315 13,578 Suwannee 0 5 5 2,630 79 2,709 Taylor 0 0 0 1,318 59 1,377 Union 0 0 0 761 32 793 Unknown 4 3 7 1,019 178 1,197 Volusia 441 16 457 29,246 4,094 33,340 Wakulla 18 5 23 2,482 53 2,535 Walton 58 0 58 4,978 55 5,033 Washington 0 0 1,531 71 1,602	Putnam						
Seminole 602 22 624 26,985 3,841 30,826 St. Johns 143 95 238 22,686 3,190 25,876 St. Lucie 416 51 467 17,331 1,297 18,628 Sumter 131 4 135 13,263 315 13,578 Suwannee 0 5 5 2,630 79 2,709 Taylor 0 0 0 1,318 59 1,377 Union 0 0 0 761 32 793 Unknown 4 3 7 1,019 178 1,197 Volusia 441 16 457 29,246 4,094 33,340 Wakulla 18 5 23 2,482 53 2,535 Walton 58 0 58 4,978 55 5,033 Washington 0 0 1,531 71 1,602	Santa Rosa					719	13,888
St. Johns 143 95 238 22,686 3,190 25,876 St. Lucie 416 51 467 17,331 1,297 18,628 Sumter 131 4 135 13,263 315 13,578 Suwannee 0 5 5 2,630 79 2,709 Taylor 0 0 0 1,318 59 1,377 Union 0 0 0 761 32 793 Unknown 4 3 7 1,019 178 1,197 Volusia 441 16 457 29,246 4,094 33,340 Wakulla 18 5 23 2,482 53 2,535 Walton 58 0 58 4,978 55 5,033 Washington 0 0 1,531 71 1,602	Sarasota						
St. Lucie 416 51 467 17,331 1,297 18,628 Sumter 131 4 135 13,263 315 13,578 Suwannee 0 5 5 2,630 79 2,709 Taylor 0 0 0 1,318 59 1,377 Union 0 0 0 761 32 793 Unknown 4 3 7 1,019 178 1,197 Volusia 441 16 457 29,246 4,094 33,340 Wakulla 18 5 23 2,482 53 2,535 Walton 58 0 58 4,978 55 5,033 Washington 0 0 1,531 71 1,602	Seminole						
Sumter 131 4 135 13,263 315 13,578 Suwannee 0 5 5 2,630 79 2,709 Taylor 0 0 0 1,318 59 1,377 Union 0 0 0 761 32 793 Unknown 4 3 7 1,019 178 1,197 Volusia 441 16 457 29,246 4,094 33,340 Wakulla 18 5 23 2,482 53 2,535 Walton 58 0 58 4,978 55 5,033 Washington 0 0 1,531 71 1,602							
Suwannee 0 5 5 2,630 79 2,709 Taylor 0 0 0 1,318 59 1,377 Union 0 0 0 761 32 793 Unknown 4 3 7 1,019 178 1,197 Volusia 441 16 457 29,246 4,094 33,340 Wakulla 18 5 23 2,482 53 2,535 Walton 58 0 58 4,978 55 5,033 Washington 0 0 1,531 71 1,602							-
Taylor 0 0 1,318 59 1,377 Union 0 0 761 32 793 Unknown 4 3 7 1,019 178 1,197 Volusia 441 16 457 29,246 4,094 33,340 Wakulla 18 5 23 2,482 53 2,535 Walton 58 0 58 4,978 55 5,033 Washington 0 0 1,531 71 1,602							•
Union 0 0 0 761 32 793 Unknown 4 3 7 1,019 178 1,197 Volusia 441 16 457 29,246 4,094 33,340 Wakulla 18 5 23 2,482 53 2,535 Walton 58 0 58 4,978 55 5,033 Washington 0 0 1,531 71 1,602							
Unknown 4 3 7 1,019 178 1,197 Volusia 441 16 457 29,246 4,094 33,340 Wakulla 18 5 23 2,482 53 2,535 Walton 58 0 58 4,978 55 5,033 Washington 0 0 1,531 71 1,602	-						
Volusia 441 16 457 29,246 4,094 33,340 Wakulla 18 5 23 2,482 53 2,535 Walton 58 0 58 4,978 55 5,033 Washington 0 0 1,531 71 1,602							
Wakulla 18 5 23 2,482 53 2,535 Walton 58 0 58 4,978 55 5,033 Washington 0 0 0 1,531 71 1,602	Volusia						
Walton 58 0 58 4,978 55 5,033 Washington 0 0 0 1,531 71 1,602	Wakulla						
Washington 0 0 1,531 71 1,602	Walton						
Total 16,471 2,211 18,682 1,224,188 155,314 1,379,502	Washington		0	0	1,531	71	1,602
	Total	16,471	2,211	18,682	1,224,188	155,314	1,379,502